

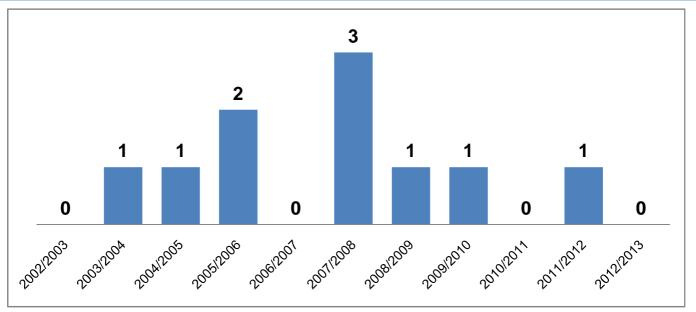
Profiles produced by The Corporate Research Team, South Gloucestershire Council. September 2013 Data collated by Strategic Planning Policy & Specialist Advice Team.

# Parish of: | Acton Turville

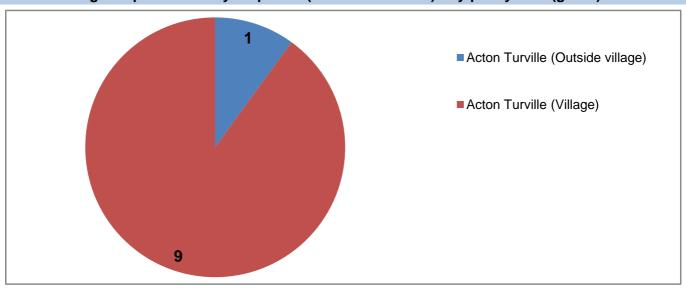
Total dwelling completions - 11 year period (2002/03 - 2012/13)

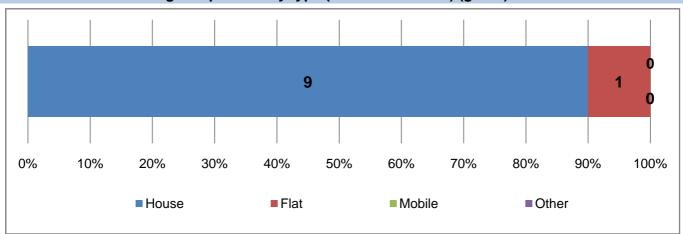
New homes built (gross):	10
Losses (through demolition or conversion):	0
Total new homes (net):	10

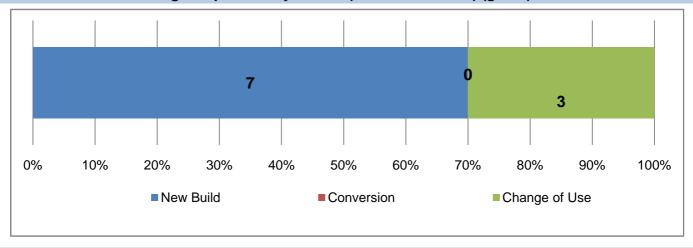
# Annual dwelling completions - trend (2002/03 - 2012/13) (gross)



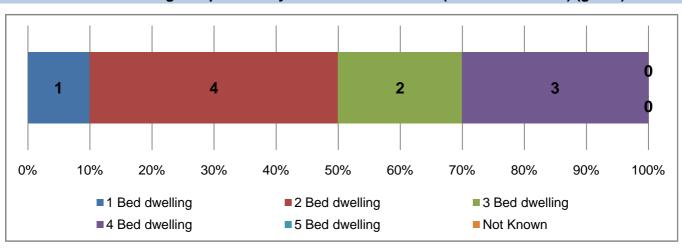
# Dwelling completions - 11 year period (2002/03 - 2012/13) - by policy area (gross)







#### Number of dwelling completions by number of bedrooms (2002/03 - 2012/13) (gross)



#### **Notes**

Profiles produced by The Corporate Research Team, South Gloucestershire Council. September 2013 Data collated by Strategic Planning Policy & Specialist Advice Team.

#### Completions - 11 year period (2002/03 - 2012/13) - by policy area (gross)

Policy areas as defined by South Gloucestershire Local Plan 2006.

# Completions by type (2002/03 - 2012/13) (gross)

Mobile: Includes caravans.

Other: Anything not falling into the other three categories and is predominantly accommodation for Gypsy / Traveller and Travelling Showpeople.

# Completions by source (2002/03 - 2012/13) (gross)

Conversions are existing houses and flats to new houses and flats

Change of use are changes of use of any other buildings to houses and flats e.g. agricultural barns, offices, shops, former industrial buildings.

#### Completions by number of bedrooms (2002/03 - 2012/13) (gross)



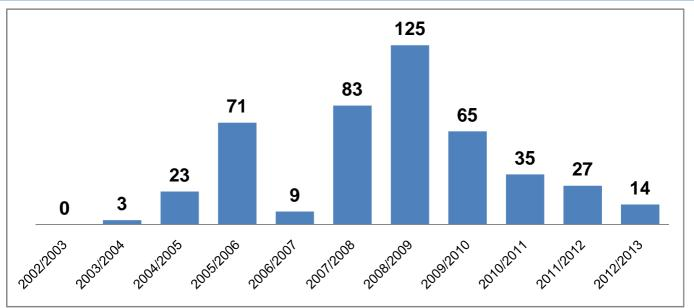
Profiles produced by The Corporate Research Team, South Gloucestershire Council. September 2013 Data collated by Strategic Planning Policy & Specialist Advice Team.

# Parish of: Almondsbury

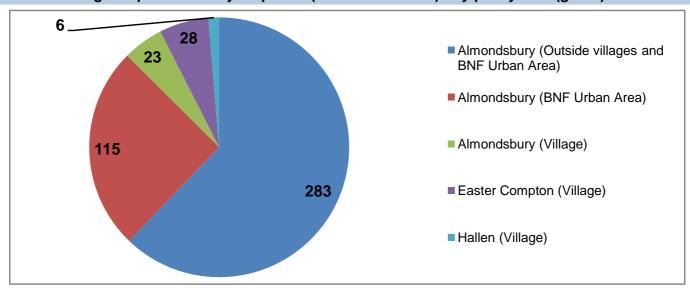
Total dwelling completions - 11 year period (2002/03 - 2012/13)

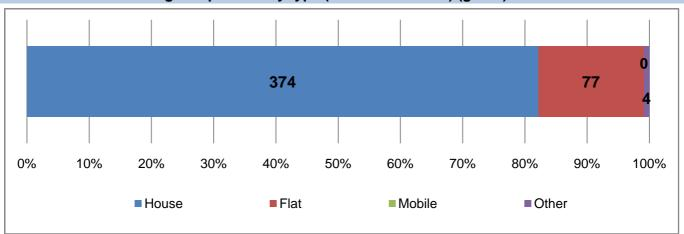
New homes built (gross):	455
Losses (through demolition or conversion):	21
Total new homes (net):	434

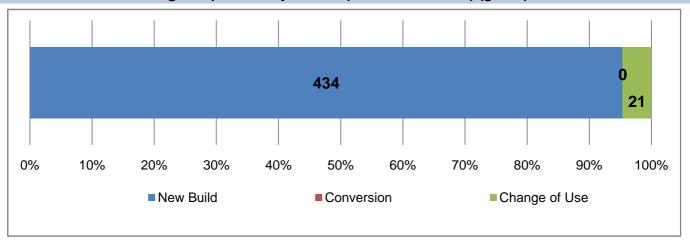
# Annual dwelling completions - trend (2002/03 - 2012/13) (gross)



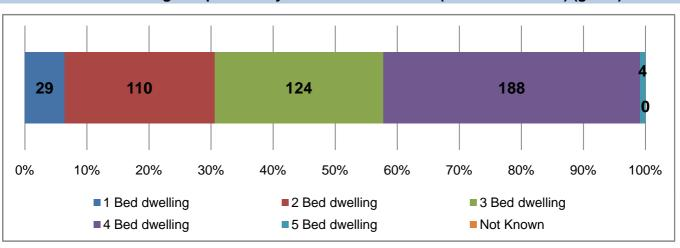
# Dwelling completions - 11 year period (2002/03 - 2012/13) - by policy area (gross)







#### Number of dwelling completions by number of bedrooms (2002/03 - 2012/13) (gross)



#### **Notes**

Profiles produced by The Corporate Research Team, South Gloucestershire Council. September 2013 Data collated by Strategic Planning Policy & Specialist Advice Team.

#### Completions - 11 year period (2002/03 - 2012/13) - by policy area (gross)

Policy areas as defined by South Gloucestershire Local Plan 2006.

#### Completions by type (2002/03 - 2012/13) (gross)

Mobile: Includes caravans.

Other: Anything not falling into the other three categories and is predominantly accommodation for Gypsy / Traveller and Travelling Showpeople.

# Completions by source (2002/03 - 2012/13) (gross)

Conversions are existing houses and flats to new houses and flats

Change of use are changes of use of any other buildings to houses and flats e.g. agricultural barns, offices, shops, former industrial buildings.

#### Completions by number of bedrooms (2002/03 - 2012/13) (gross)



Profiles produced by The Corporate Research Team, South Gloucestershire Council. September 2013 Data collated by Strategic Planning Policy & Specialist Advice Team.

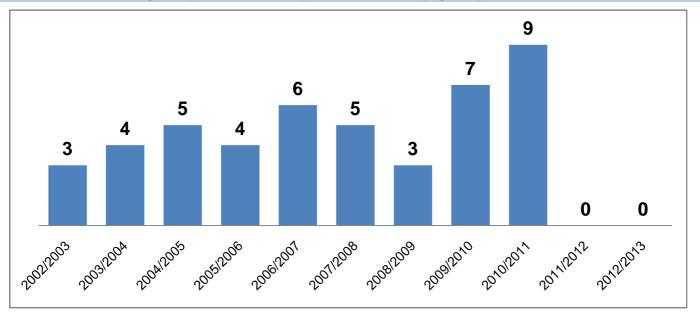
#### Parish of:

**Alveston** 

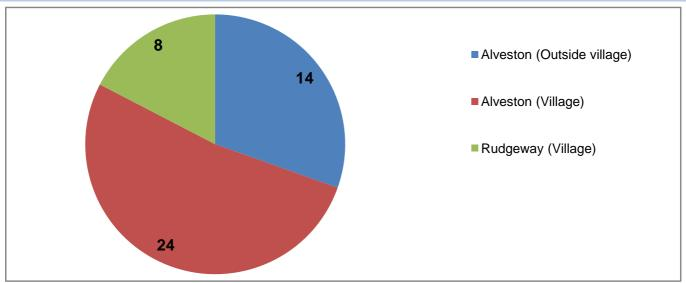
# Total dwelling completions - 11 year period (2002/03 - 2012/13)

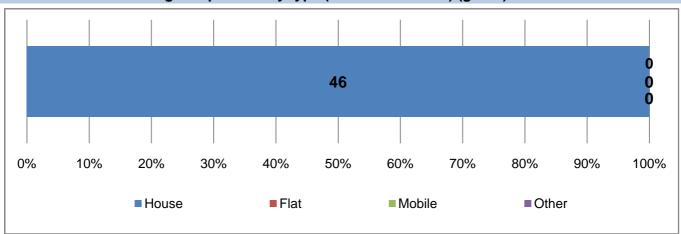
New homes built (gross):	46
Losses (through demolition or conversion):	6
Total new homes (net):	40

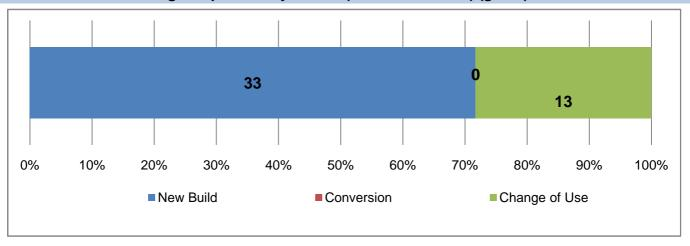
#### Annual dwelling completions - trend (2002/03 - 2012/13) (gross)



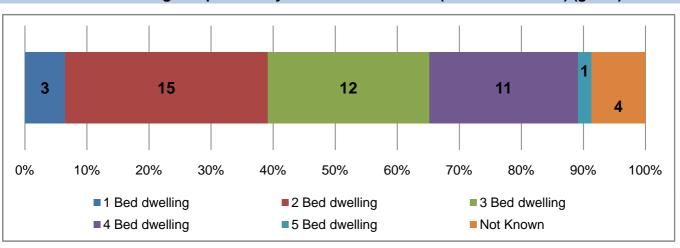
# Dwelling completions - 11 year period (2002/03 - 2012/13) - by policy area (gross)







#### Number of dwelling completions by number of bedrooms (2002/03 - 2012/13) (gross)



#### **Notes**

Profiles produced by The Corporate Research Team, South Gloucestershire Council. September 2013 Data collated by Strategic Planning Policy & Specialist Advice Team.

#### Completions - 11 year period (2002/03 - 2012/13) - by policy area (gross)

Policy areas as defined by South Gloucestershire Local Plan 2006.

# Completions by type (2002/03 - 2012/13) (gross)

Mobile: Includes caravans.

Other: Anything not falling into the other three categories and is predominantly accommodation for Gypsy / Traveller and Travelling Showpeople.

# Completions by source (2002/03 - 2012/13) (gross)

Conversions are existing houses and flats to new houses and flats

Change of use are changes of use of any other buildings to houses and flats e.g. agricultural barns, offices, shops, former industrial buildings.

# Completions by number of bedrooms (2002/03 - 2012/13) (gross)



Profiles produced by The Corporate Research Team, South Gloucestershire Council. September 2013 Data collated by Strategic Planning Policy & Specialist Advice Team.

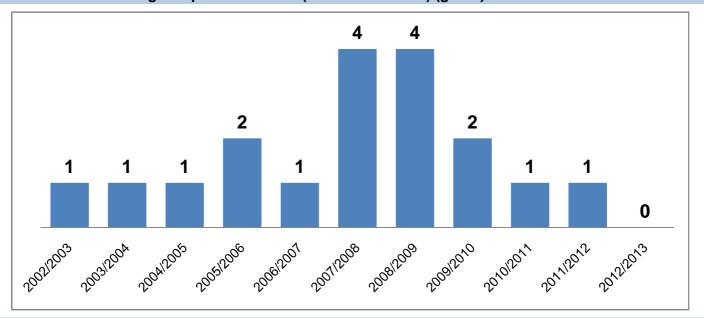
#### Parish of:

**Aust** 

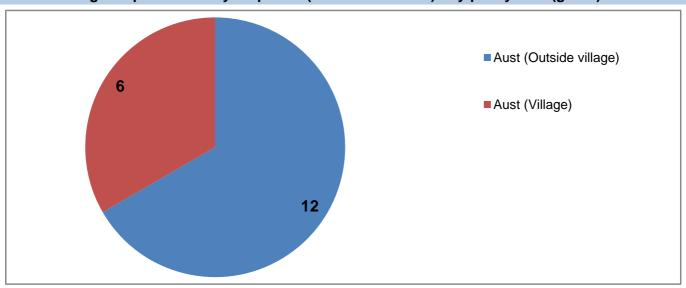
# Total dwelling completions - 11 year period (2002/03 - 2012/13)

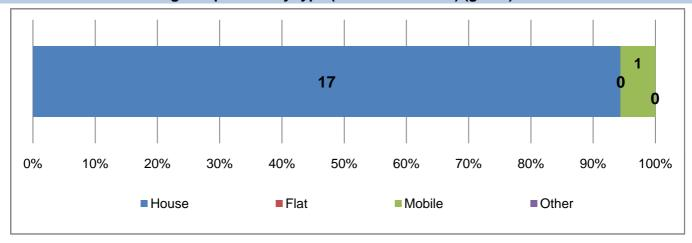
New homes built (gross):	18
Losses (through demolition or conversion):	2
Total new homes (net):	16

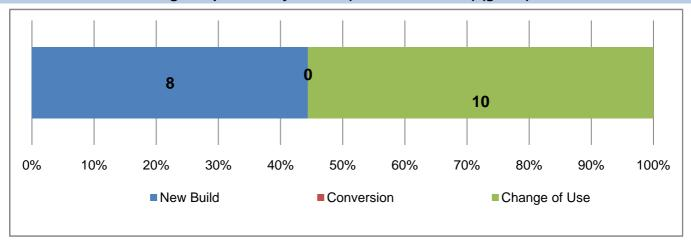
# Annual dwelling completions - trend (2002/03 - 2012/13) (gross)



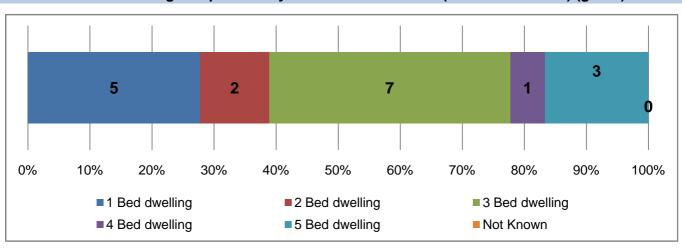
# Dwelling completions - 11 year period (2002/03 - 2012/13) - by policy area (gross)







#### Number of dwelling completions by number of bedrooms (2002/03 - 2012/13) (gross)



#### **Notes**

Profiles produced by The Corporate Research Team, South Gloucestershire Council. September 2013 Data collated by Strategic Planning Policy & Specialist Advice Team.

#### Completions - 11 year period (2002/03 - 2012/13) - by policy area (gross)

Policy areas as defined by South Gloucestershire Local Plan 2006.

#### Completions by type (2002/03 - 2012/13) (gross)

Mobile: Includes caravans.

Other: Anything not falling into the other three categories and is predominantly accommodation for Gypsy / Traveller and Travelling Showpeople.

# Completions by source (2002/03 - 2012/13) (gross)

Conversions are existing houses and flats to new houses and flats

Change of use are changes of use of any other buildings to houses and flats e.g. agricultural barns, offices, shops, former industrial buildings.

#### Completions by number of bedrooms (2002/03 - 2012/13) (gross)



Profiles produced by The Corporate Research Team, South Gloucestershire Council. September 2013 Data collated by Strategic Planning Policy & Specialist Advice Team.

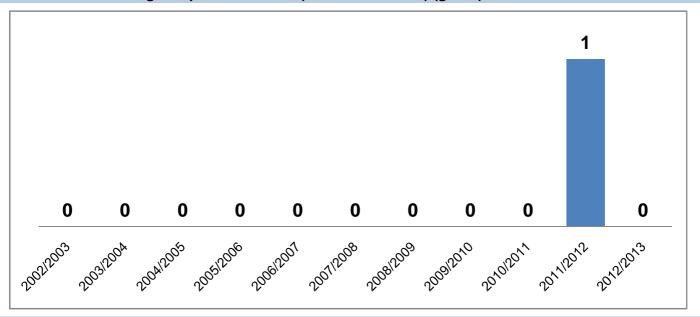
#### Parish of:

**Badminton** 

Total dwelling completions - 11 year period (2002/03 - 2012/13)

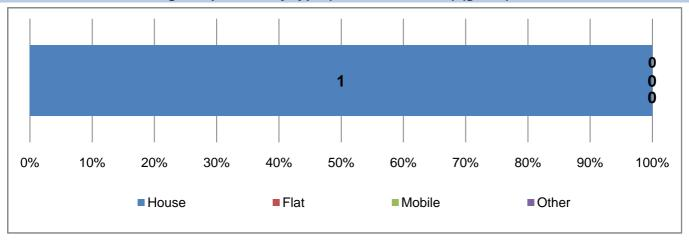
New homes built (gross):	1
Losses (through demolition or conversion):	0
Total new homes (net):	1

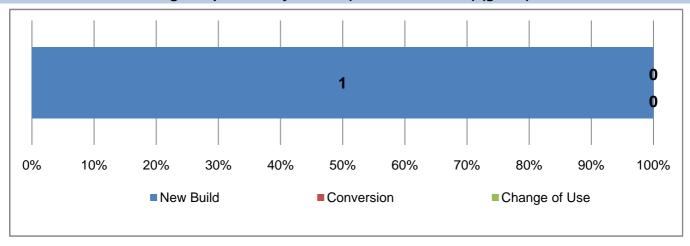
# Annual dwelling completions - trend (2002/03 - 2012/13) (gross)



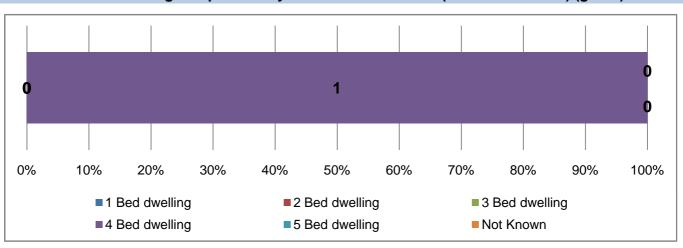
# Dwelling completions - 11 year period (2002/03 - 2012/13) - by policy area (gross)

No sub-policy areas within this area





#### Number of dwelling completions by number of bedrooms (2002/03 - 2012/13) (gross)



#### **Notes**

Profiles produced by The Corporate Research Team, South Gloucestershire Council. September 2013 Data collated by Strategic Planning Policy & Specialist Advice Team.

#### Completions - 11 year period (2002/03 - 2012/13) - by policy area (gross)

Policy areas as defined by South Gloucestershire Local Plan 2006.

# Completions by type (2002/03 - 2012/13) (gross)

Mobile: Includes caravans.

Other: Anything not falling into the other three categories and is predominantly accommodation for Gypsy / Traveller and Travelling Showpeople.

# Completions by source (2002/03 - 2012/13) (gross)

Conversions are existing houses and flats to new houses and flats

Change of use are changes of use of any other buildings to houses and flats e.g. agricultural barns, offices, shops, former industrial buildings.

#### Completions by number of bedrooms (2002/03 - 2012/13) (gross)



Profiles produced by The Corporate Research Team, South Gloucestershire Council. September 2013 Data collated by Strategic Planning Policy & Specialist Advice Team.

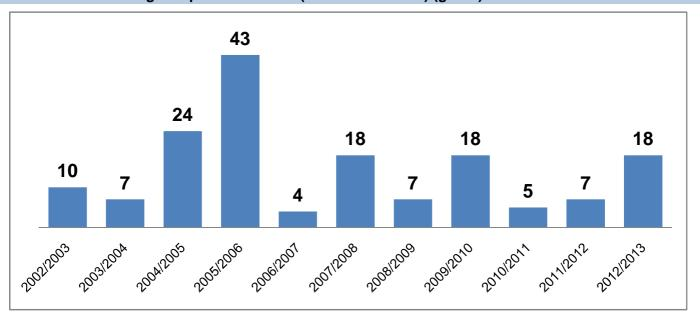
#### Parish of:

**Bitton** 

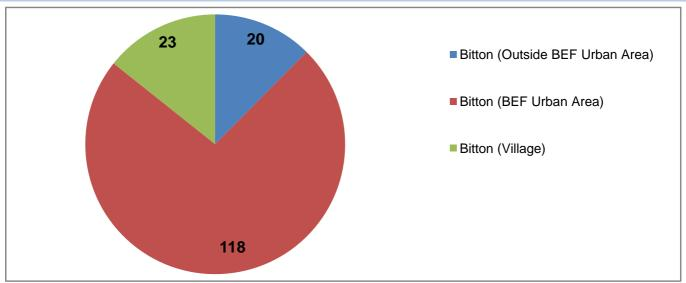
# Total dwelling completions - 11 year period (2002/03 - 2012/13)

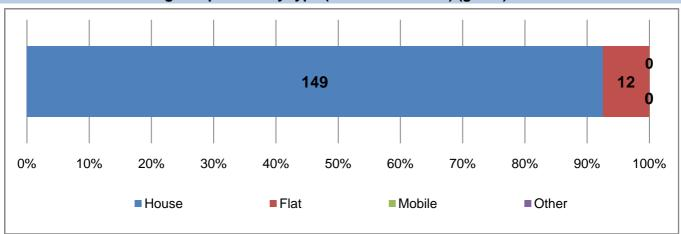
New homes built (gross):	161
Losses (through demolition or conversion):	50
Total new homes (net):	111

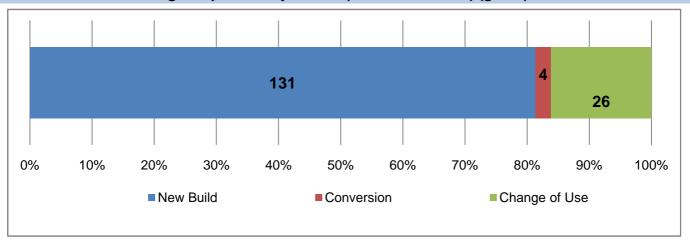
# Annual dwelling completions - trend (2002/03 - 2012/13) (gross)



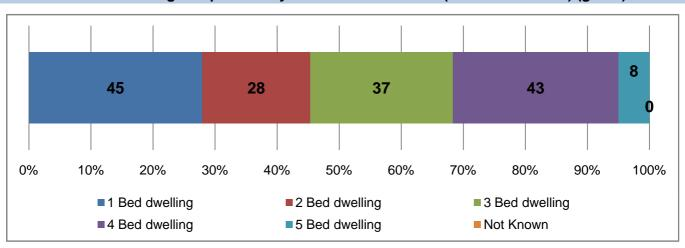
# Dwelling completions - 11 year period (2002/03 - 2012/13) - by policy area (gross)







#### Number of dwelling completions by number of bedrooms (2002/03 - 2012/13) (gross)



#### **Notes**

Profiles produced by The Corporate Research Team, South Gloucestershire Council. September 2013 Data collated by Strategic Planning Policy & Specialist Advice Team.

#### Completions - 11 year period (2002/03 - 2012/13) - by policy area (gross)

Policy areas as defined by South Gloucestershire Local Plan 2006.

# Completions by type (2002/03 - 2012/13) (gross)

Mobile: Includes caravans.

Other: Anything not falling into the other three categories and is predominantly accommodation for Gypsy / Traveller and Travelling Showpeople.

# Completions by source (2002/03 - 2012/13) (gross)

Conversions are existing houses and flats to new houses and flats

Change of use are changes of use of any other buildings to houses and flats e.g. agricultural barns, offices, shops, former industrial buildings.

#### Completions by number of bedrooms (2002/03 - 2012/13) (gross)



Profiles produced by The Corporate Research Team, South Gloucestershire Council. September 2013 Data collated by Strategic Planning Policy & Specialist Advice Team.

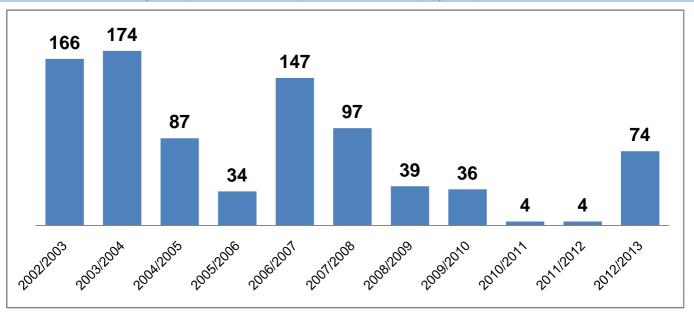
# Parish of: B

**Bradley Stoke** 

# Total dwelling completions - 11 year period (2002/03 - 2012/13)

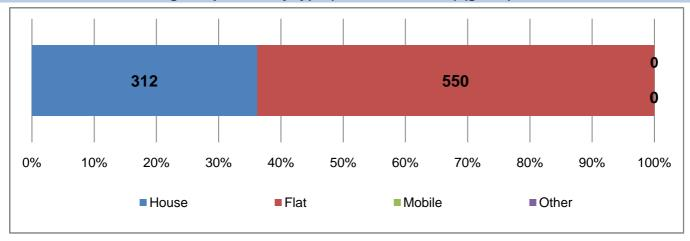
New homes built (gross):	862
Losses (through demolition or conversion):	5
Total new homes (net):	857

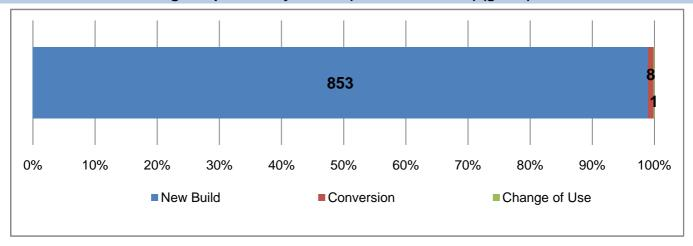
#### Annual dwelling completions - trend (2002/03 - 2012/13) (gross)



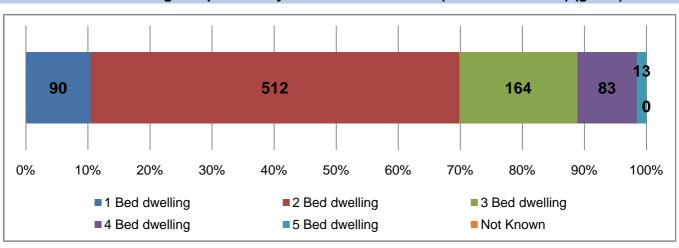
# Dwelling completions - 11 year period (2002/03 - 2012/13) - by policy area (gross)

No sub-policy areas within this area





#### Number of dwelling completions by number of bedrooms (2002/03 - 2012/13) (gross)



#### **Notes**

Profiles produced by The Corporate Research Team, South Gloucestershire Council. September 2013 Data collated by Strategic Planning Policy & Specialist Advice Team.

#### Completions - 11 year period (2002/03 - 2012/13) - by policy area (gross)

Policy areas as defined by South Gloucestershire Local Plan 2006.

#### Completions by type (2002/03 - 2012/13) (gross)

Mobile: Includes caravans.

Other: Anything not falling into the other three categories and is predominantly accommodation for Gypsy / Traveller and Travelling Showpeople.

# Completions by source (2002/03 - 2012/13) (gross)

Conversions are existing houses and flats to new houses and flats

Change of use are changes of use of any other buildings to houses and flats e.g. agricultural barns, offices, shops, former industrial buildings.

#### Completions by number of bedrooms (2002/03 - 2012/13) (gross)



Profiles produced by The Corporate Research Team, South Gloucestershire Council. September 2013 Data collated by Strategic Planning Policy & Specialist Advice Team.

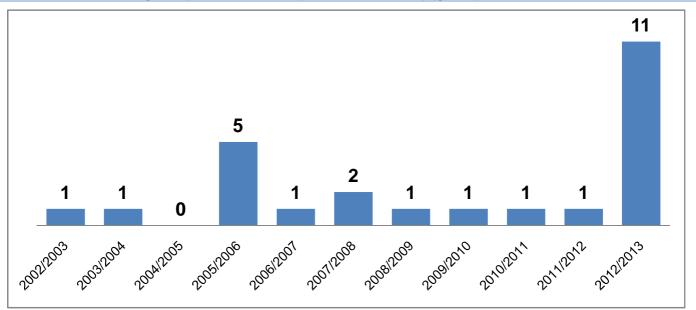
#### Parish of:

**Charfield** 

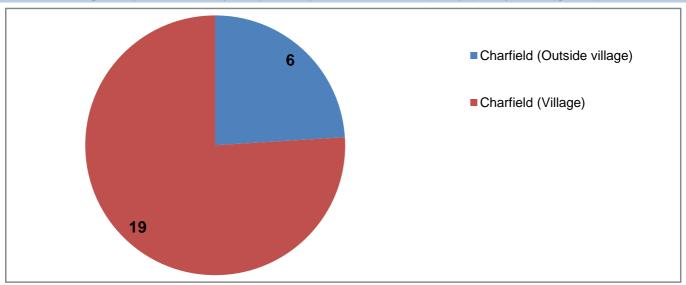
# Total dwelling completions - 11 year period (2002/03 - 2012/13)

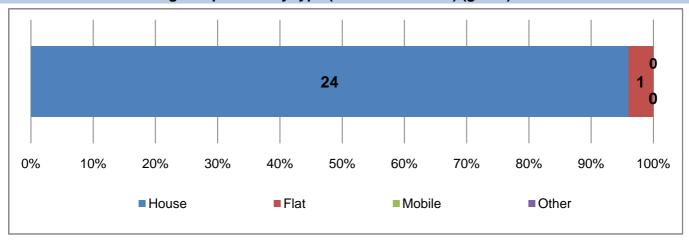
New homes built (gross):	25
Losses (through demolition or conversion):	2
Total new homes (net):	23

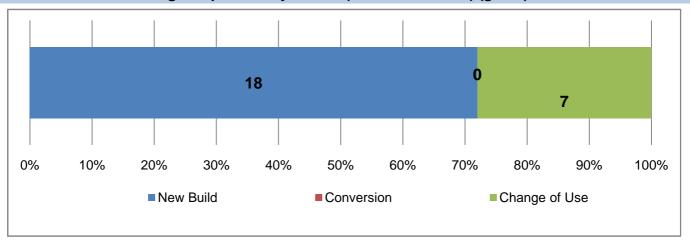
#### Annual dwelling completions - trend (2002/03 - 2012/13) (gross)



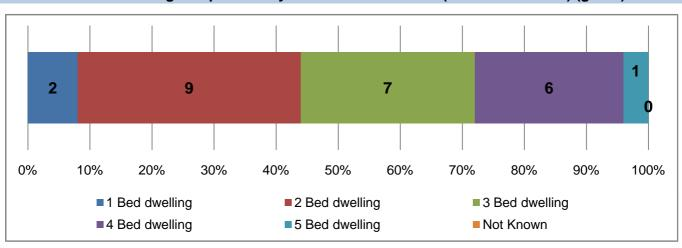
# Dwelling completions - 11 year period (2002/03 - 2012/13) - by policy area (gross)







#### Number of dwelling completions by number of bedrooms (2002/03 - 2012/13) (gross)



#### **Notes**

Profiles produced by The Corporate Research Team, South Gloucestershire Council. September 2013 Data collated by Strategic Planning Policy & Specialist Advice Team.

#### Completions - 11 year period (2002/03 - 2012/13) - by policy area (gross)

Policy areas as defined by South Gloucestershire Local Plan 2006.

#### Completions by type (2002/03 - 2012/13) (gross)

Mobile: Includes caravans.

Other: Anything not falling into the other three categories and is predominantly accommodation for Gypsy / Traveller and Travelling Showpeople.

# Completions by source (2002/03 - 2012/13) (gross)

Conversions are existing houses and flats to new houses and flats

Change of use are changes of use of any other buildings to houses and flats e.g. agricultural barns, offices, shops, former industrial buildings.

# Completions by number of bedrooms (2002/03 - 2012/13) (gross)



Profiles produced by The Corporate Research Team, South Gloucestershire Council. September 2013 Data collated by Strategic Planning Policy & Specialist Advice Team.

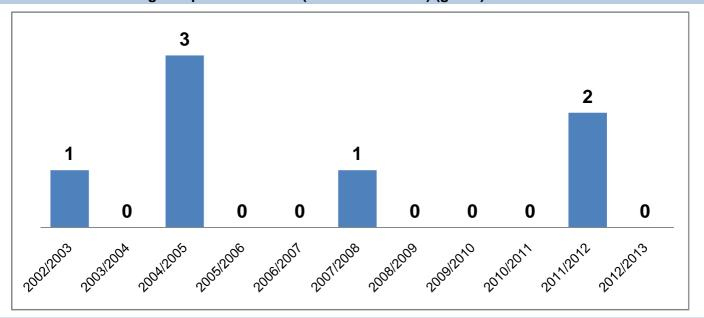
#### Parish of:

**Cold Ashton** 

# Total dwelling completions - 11 year period (2002/03 - 2012/13)

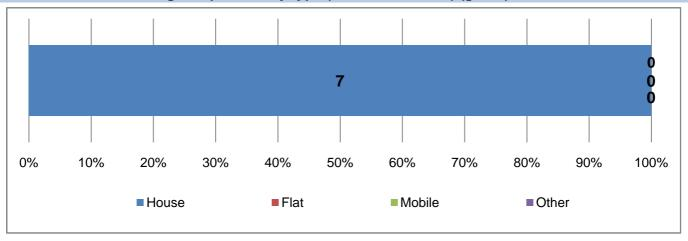
New homes built (gross):	7
Losses (through demolition or conversion):	0
Total new homes (net):	7

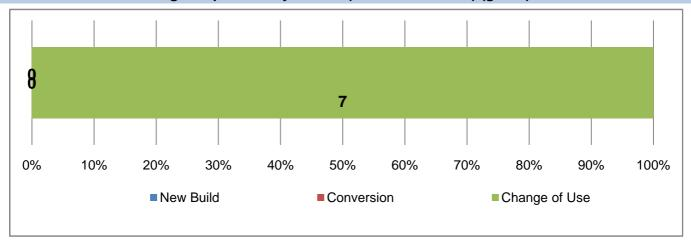
# Annual dwelling completions - trend (2002/03 - 2012/13) (gross)



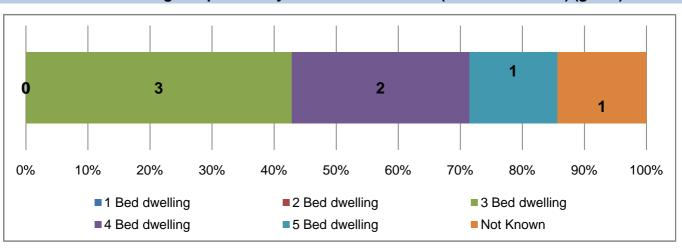
# Dwelling completions - 11 year period (2002/03 - 2012/13) - by policy area (gross)

No sub-policy areas within this area





#### Number of dwelling completions by number of bedrooms (2002/03 - 2012/13) (gross)



#### **Notes**

Profiles produced by The Corporate Research Team, South Gloucestershire Council. September 2013 Data collated by Strategic Planning Policy & Specialist Advice Team.

#### Completions - 11 year period (2002/03 - 2012/13) - by policy area (gross)

Policy areas as defined by South Gloucestershire Local Plan 2006.

# Completions by type (2002/03 - 2012/13) (gross)

Mobile: Includes caravans.

Other: Anything not falling into the other three categories and is predominantly accommodation for Gypsy / Traveller and Travelling Showpeople.

# Completions by source (2002/03 - 2012/13) (gross)

Conversions are existing houses and flats to new houses and flats

Change of use are changes of use of any other buildings to houses and flats e.g. agricultural barns, offices, shops, former industrial buildings.

# Completions by number of bedrooms (2002/03 - 2012/13) (gross)



Profiles produced by The Corporate Research Team, South Gloucestershire Council. September 2013 Data collated by Strategic Planning Policy & Specialist Advice Team.

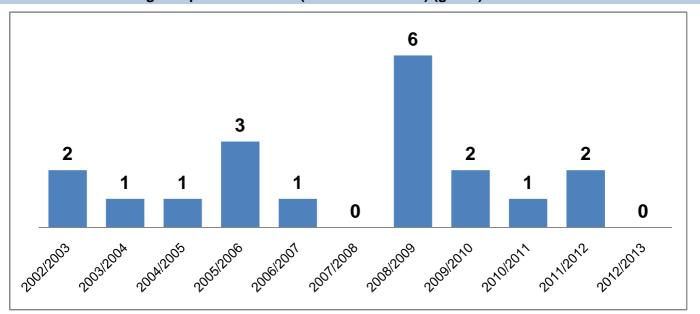
#### Parish of:

Cromhall

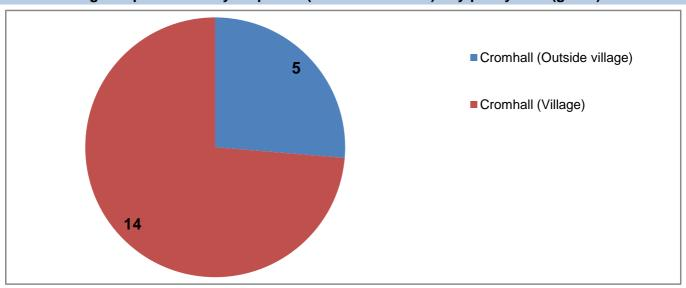
# Total dwelling completions - 11 year period (2002/03 - 2012/13)

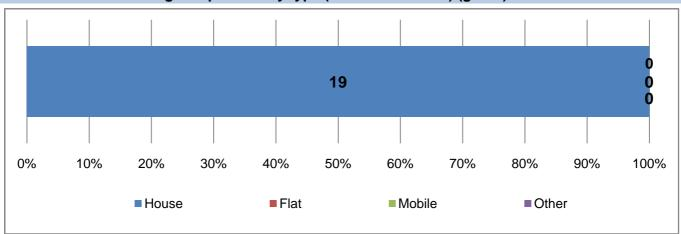
New homes built (gross):	19
Losses (through demolition or conversion):	3
Total new homes (net):	16

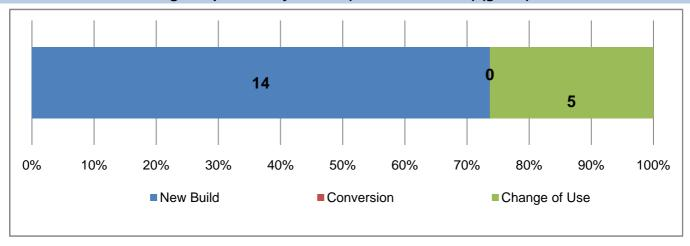
# Annual dwelling completions - trend (2002/03 - 2012/13) (gross)



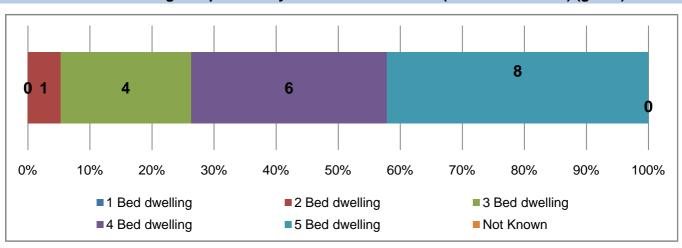
# Dwelling completions - 11 year period (2002/03 - 2012/13) - by policy area (gross)







#### Number of dwelling completions by number of bedrooms (2002/03 - 2012/13) (gross)



#### **Notes**

Profiles produced by The Corporate Research Team, South Gloucestershire Council. September 2013 Data collated by Strategic Planning Policy & Specialist Advice Team.

#### Completions - 11 year period (2002/03 - 2012/13) - by policy area (gross)

Policy areas as defined by South Gloucestershire Local Plan 2006.

#### Completions by type (2002/03 - 2012/13) (gross)

Mobile: Includes caravans.

Other: Anything not falling into the other three categories and is predominantly accommodation for Gypsy / Traveller and Travelling Showpeople.

# Completions by source (2002/03 - 2012/13) (gross)

Conversions are existing houses and flats to new houses and flats

Change of use are changes of use of any other buildings to houses and flats e.g. agricultural barns, offices, shops, former industrial buildings.

# Completions by number of bedrooms (2002/03 - 2012/13) (gross)



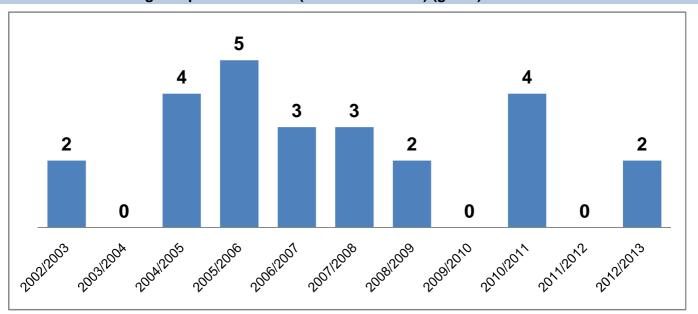
Profiles produced by The Corporate Research Team, South Gloucestershire Council. September 2013 Data collated by Strategic Planning Policy & Specialist Advice Team.

Parish of: Dodington

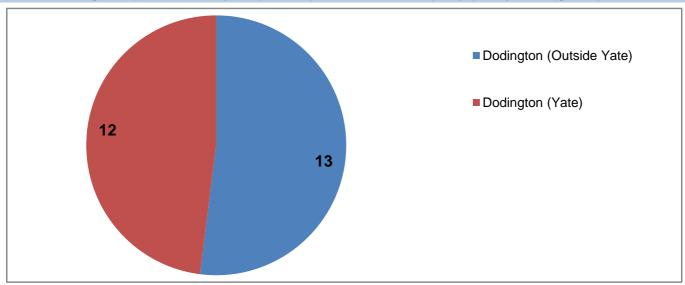
Total dwelling completions - 11 year period (2002/03 - 2012/13)

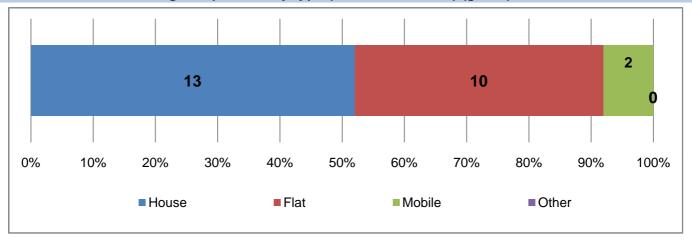
New homes built (gross):	25
Losses (through demolition or conversion):	8
Total new homes (net):	17

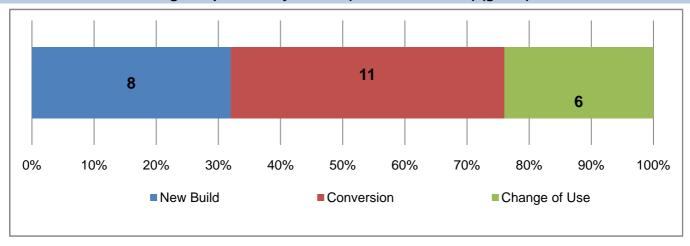
# Annual dwelling completions - trend (2002/03 - 2012/13) (gross)



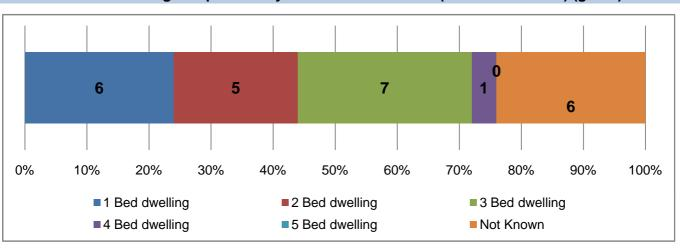
# Dwelling completions - 11 year period (2002/03 - 2012/13) - by policy area (gross)







#### Number of dwelling completions by number of bedrooms (2002/03 - 2012/13) (gross)



#### **Notes**

Profiles produced by The Corporate Research Team, South Gloucestershire Council. September 2013 Data collated by Strategic Planning Policy & Specialist Advice Team.

#### Completions - 11 year period (2002/03 - 2012/13) - by policy area (gross)

Policy areas as defined by South Gloucestershire Local Plan 2006.

# Completions by type (2002/03 - 2012/13) (gross)

Mobile: Includes caravans.

Other: Anything not falling into the other three categories and is predominantly accommodation for Gypsy / Traveller and Travelling Showpeople.

# Completions by source (2002/03 - 2012/13) (gross)

Conversions are existing houses and flats to new houses and flats

Change of use are changes of use of any other buildings to houses and flats e.g. agricultural barns, offices, shops, former industrial buildings.

# Completions by number of bedrooms (2002/03 - 2012/13) (gross)



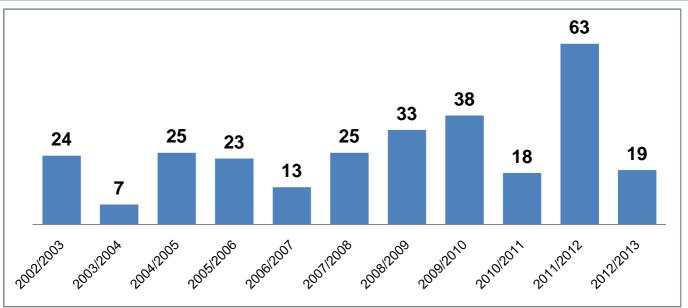
Profiles produced by The Corporate Research Team, South Gloucestershire Council. September 2013 Data collated by Strategic Planning Policy & Specialist Advice Team.

# Parish of: Downend and Bromley Heath

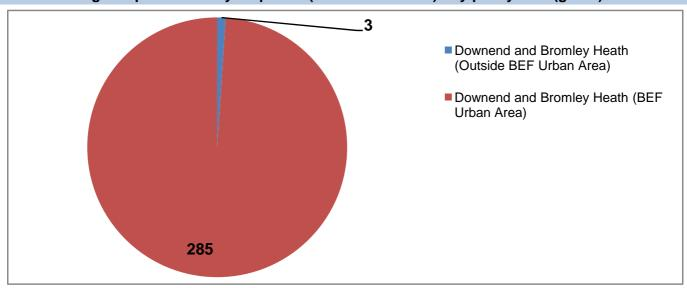
Total dwelling completions - 11 year period (2002/03 - 2012/13)

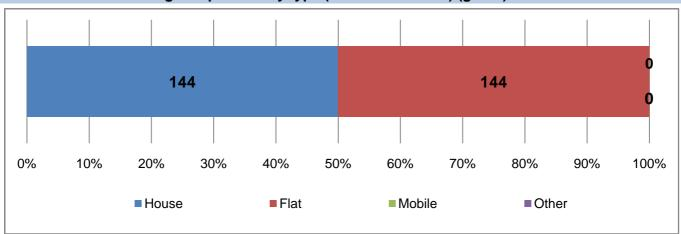
New homes built (gross):	288
Losses (through demolition or conversion):	41
Total new homes (net):	247

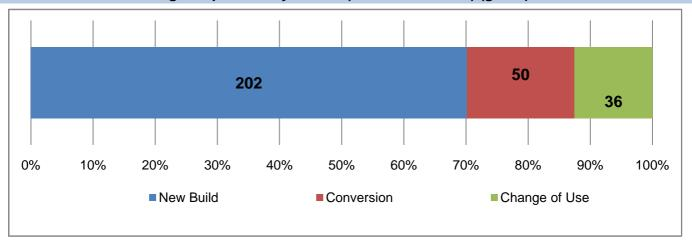
# Annual dwelling completions - trend (2002/03 - 2012/13) (gross)



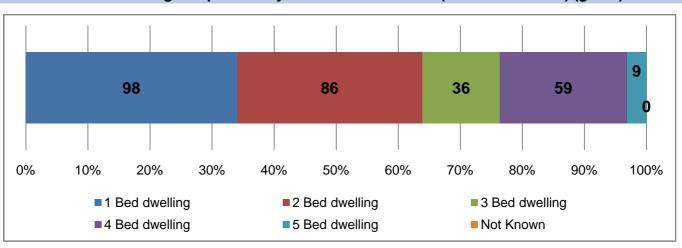
# Dwelling completions - 11 year period (2002/03 - 2012/13) - by policy area (gross)







#### Number of dwelling completions by number of bedrooms (2002/03 - 2012/13) (gross)



#### **Notes**

Profiles produced by The Corporate Research Team, South Gloucestershire Council. September 2013 Data collated by Strategic Planning Policy & Specialist Advice Team.

#### Completions - 11 year period (2002/03 - 2012/13) - by policy area (gross)

Policy areas as defined by South Gloucestershire Local Plan 2006.

# Completions by type (2002/03 - 2012/13) (gross)

Mobile: Includes caravans.

Other: Anything not falling into the other three categories and is predominantly accommodation for Gypsy / Traveller and Travelling Showpeople.

# Completions by source (2002/03 - 2012/13) (gross)

Conversions are existing houses and flats to new houses and flats

Change of use are changes of use of any other buildings to houses and flats e.g. agricultural barns, offices, shops, former industrial buildings.

#### Completions by number of bedrooms (2002/03 - 2012/13) (gross)



Profiles produced by The Corporate Research Team, South Gloucestershire Council. September 2013 Data collated by Strategic Planning Policy & Specialist Advice Team.

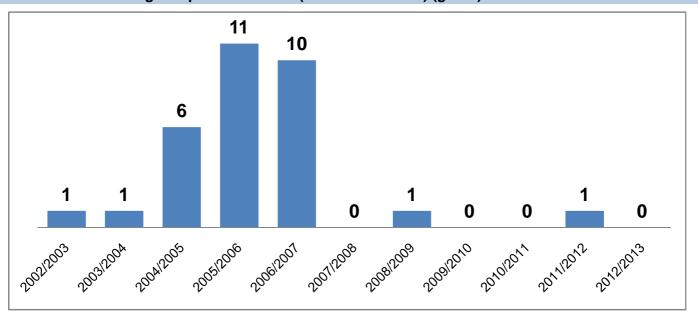
#### Parish of:

**Doynton** 

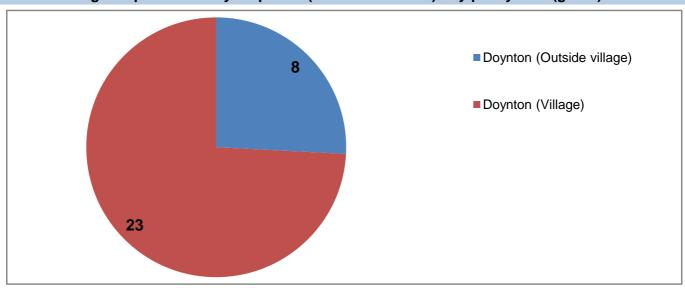
# Total dwelling completions - 11 year period (2002/03 - 2012/13)

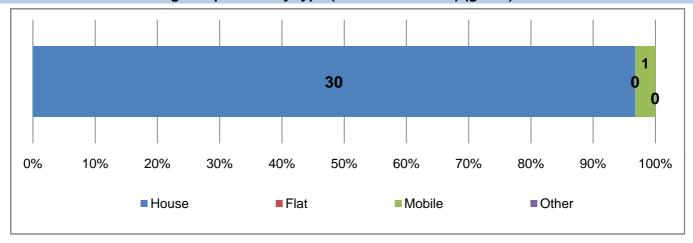
New homes built (gross):	31
Losses (through demolition or conversion):	17
Total new homes (net):	14

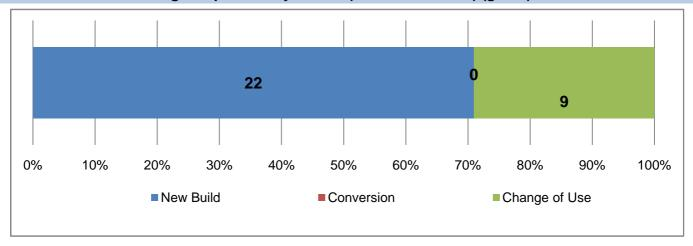
# Annual dwelling completions - trend (2002/03 - 2012/13) (gross)



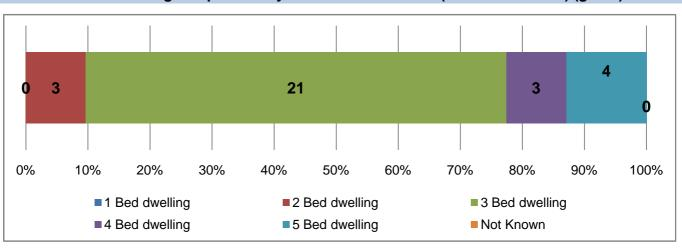
# Dwelling completions - 11 year period (2002/03 - 2012/13) - by policy area (gross)







#### Number of dwelling completions by number of bedrooms (2002/03 - 2012/13) (gross)



#### **Notes**

Profiles produced by The Corporate Research Team, South Gloucestershire Council. September 2013 Data collated by Strategic Planning Policy & Specialist Advice Team.

#### Completions - 11 year period (2002/03 - 2012/13) - by policy area (gross)

Policy areas as defined by South Gloucestershire Local Plan 2006.

#### Completions by type (2002/03 - 2012/13) (gross)

Mobile: Includes caravans.

Other: Anything not falling into the other three categories and is predominantly accommodation for Gypsy / Traveller and Travelling Showpeople.

# Completions by source (2002/03 - 2012/13) (gross)

Conversions are existing houses and flats to new houses and flats

Change of use are changes of use of any other buildings to houses and flats e.g. agricultural barns, offices, shops, former industrial buildings.

#### Completions by number of bedrooms (2002/03 - 2012/13) (gross)



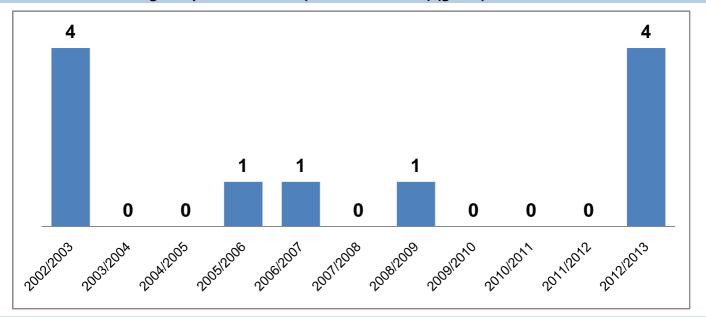
Profiles produced by The Corporate Research Team, South Gloucestershire Council. September 2013 Data collated by Strategic Planning Policy & Specialist Advice Team.

# Parish of: | Dyrham & Hinton

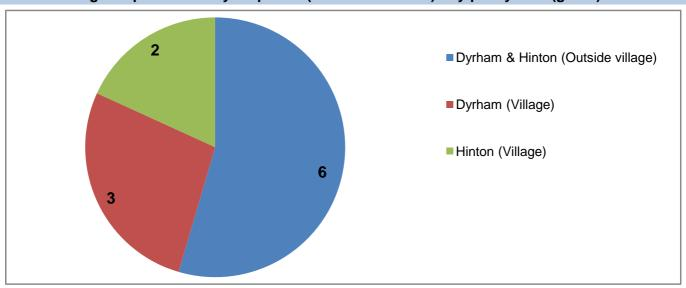
# Total dwelling completions - 11 year period (2002/03 - 2012/13)

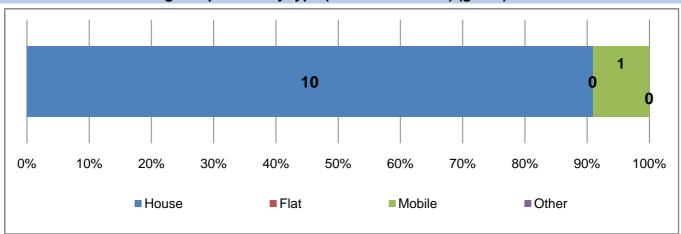
New homes built (gross):	11
Losses (through demolition or conversion):	1
Total new homes (net):	10

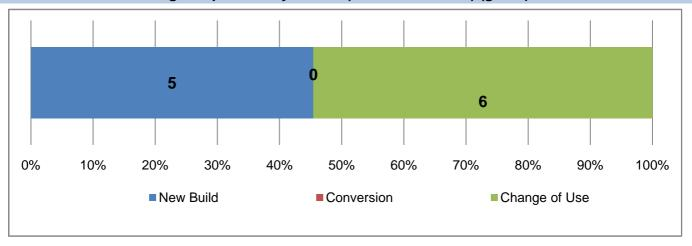
# Annual dwelling completions - trend (2002/03 - 2012/13) (gross)



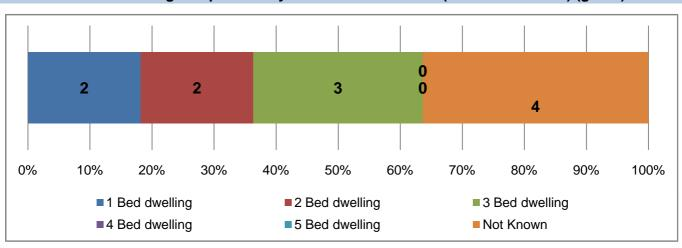
# Dwelling completions - 11 year period (2002/03 - 2012/13) - by policy area (gross)







#### Number of dwelling completions by number of bedrooms (2002/03 - 2012/13) (gross)



#### **Notes**

Profiles produced by The Corporate Research Team, South Gloucestershire Council. September 2013 Data collated by Strategic Planning Policy & Specialist Advice Team.

#### Completions - 11 year period (2002/03 - 2012/13) - by policy area (gross)

Policy areas as defined by South Gloucestershire Local Plan 2006.

#### Completions by type (2002/03 - 2012/13) (gross)

Mobile: Includes caravans.

Other: Anything not falling into the other three categories and is predominantly accommodation for Gypsy / Traveller and Travelling Showpeople.

# Completions by source (2002/03 - 2012/13) (gross)

Conversions are existing houses and flats to new houses and flats

Change of use are changes of use of any other buildings to houses and flats e.g. agricultural barns, offices, shops, former industrial buildings.

#### Completions by number of bedrooms (2002/03 - 2012/13) (gross)



Profiles produced by The Corporate Research Team, South Gloucestershire Council. September 2013 Data collated by Strategic Planning Policy & Specialist Advice Team.

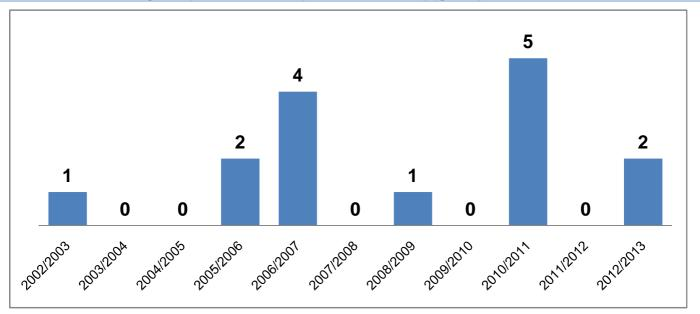
#### Parish of:

**Falfield** 

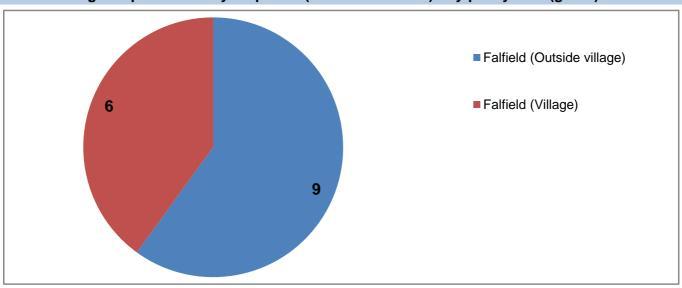
# Total dwelling completions - 11 year period (2002/03 - 2012/13)

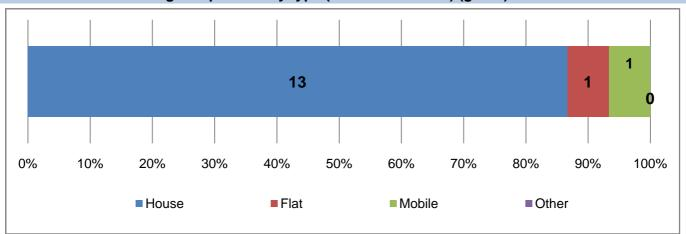
New homes built (gross):	15
Losses (through demolition or conversion):	2
Total new homes (net):	13

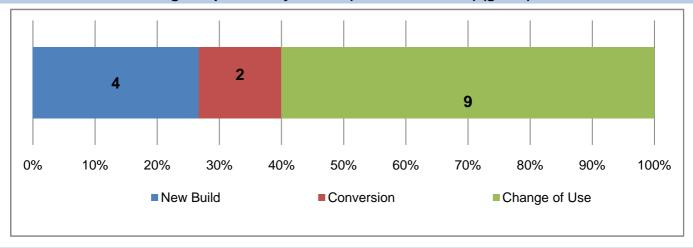
#### Annual dwelling completions - trend (2002/03 - 2012/13) (gross)



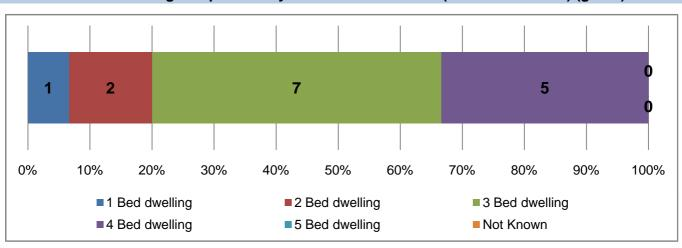
# Dwelling completions - 11 year period (2002/03 - 2012/13) - by policy area (gross)







#### Number of dwelling completions by number of bedrooms (2002/03 - 2012/13) (gross)



#### **Notes**

Profiles produced by The Corporate Research Team, South Gloucestershire Council. September 2013 Data collated by Strategic Planning Policy & Specialist Advice Team.

#### Completions - 11 year period (2002/03 - 2012/13) - by policy area (gross)

Policy areas as defined by South Gloucestershire Local Plan 2006.

#### Completions by type (2002/03 - 2012/13) (gross)

Mobile: Includes caravans.

Other: Anything not falling into the other three categories and is predominantly accommodation for Gypsy / Traveller and Travelling Showpeople.

# Completions by source (2002/03 - 2012/13) (gross)

Conversions are existing houses and flats to new houses and flats

Change of use are changes of use of any other buildings to houses and flats e.g. agricultural barns, offices, shops, former industrial buildings.

#### Completions by number of bedrooms (2002/03 - 2012/13) (gross)



Profiles produced by The Corporate Research Team, South Gloucestershire Council. September 2013 Data collated by Strategic Planning Policy & Specialist Advice Team.

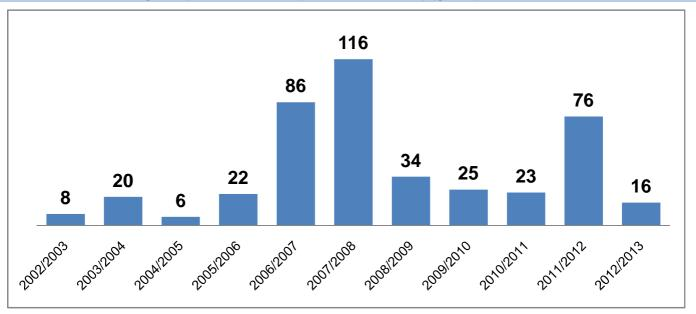
Parish of:

**Filton** 

# Total dwelling completions - 11 year period (2002/03 - 2012/13)

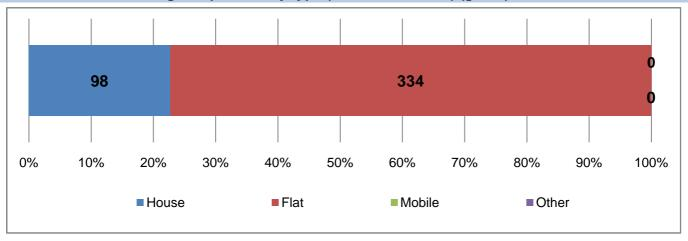
New homes built (gross):	432
Losses (through demolition or conversion):	78
Total new homes (net):	354

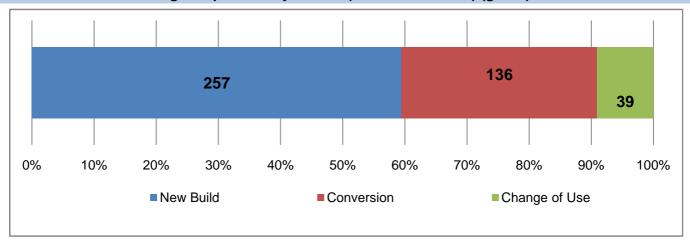
#### Annual dwelling completions - trend (2002/03 - 2012/13) (gross)



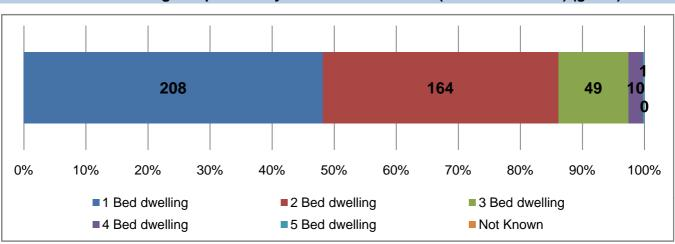
#### Dwelling completions - 11 year period (2002/03 - 2012/13) - by policy area (gross)

No sub-policy areas within this area





#### Number of dwelling completions by number of bedrooms (2002/03 - 2012/13) (gross)



#### **Notes**

Profiles produced by The Corporate Research Team, South Gloucestershire Council. September 2013 Data collated by Strategic Planning Policy & Specialist Advice Team.

#### Completions - 11 year period (2002/03 - 2012/13) - by policy area (gross)

Policy areas as defined by South Gloucestershire Local Plan 2006.

#### Completions by type (2002/03 - 2012/13) (gross)

Mobile: Includes caravans.

Other: Anything not falling into the other three categories and is predominantly accommodation for Gypsy / Traveller and Travelling Showpeople.

# Completions by source (2002/03 - 2012/13) (gross)

Conversions are existing houses and flats to new houses and flats

Change of use are changes of use of any other buildings to houses and flats e.g. agricultural barns, offices, shops, former industrial buildings.

#### Completions by number of bedrooms (2002/03 - 2012/13) (gross)



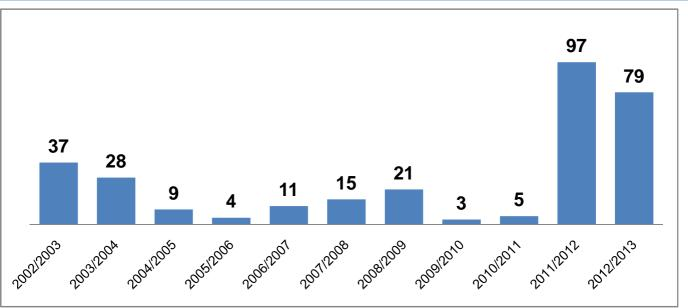
Profiles produced by The Corporate Research Team, South Gloucestershire Council. September 2013 Data collated by Strategic Planning Policy & Specialist Advice Team.

# Parish of: Frampton Cotterell

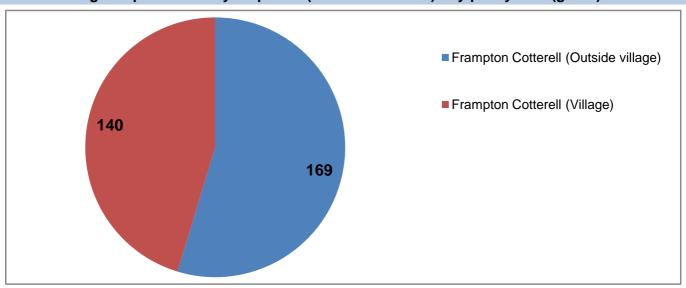
Total dwelling completions - 11 year period (2002/03 - 2012/13)

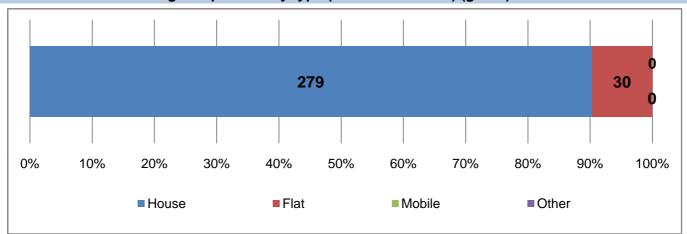
New homes built (gross):	309
Losses (through demolition or conversion):	13
Total new homes (net):	296

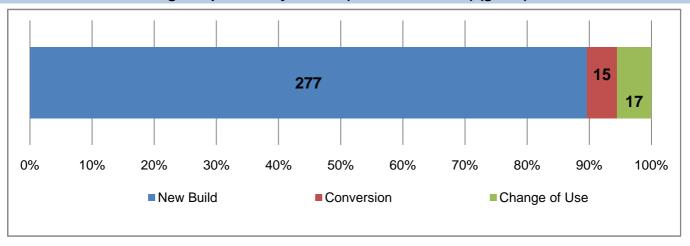
# Annual dwelling completions - trend (2002/03 - 2012/13) (gross)



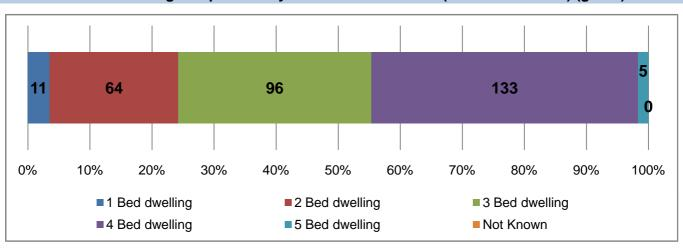
# Dwelling completions - 11 year period (2002/03 - 2012/13) - by policy area (gross)







#### Number of dwelling completions by number of bedrooms (2002/03 - 2012/13) (gross)



#### **Notes**

Profiles produced by The Corporate Research Team, South Gloucestershire Council. September 2013 Data collated by Strategic Planning Policy & Specialist Advice Team.

#### Completions - 11 year period (2002/03 - 2012/13) - by policy area (gross)

Policy areas as defined by South Gloucestershire Local Plan 2006.

# Completions by type (2002/03 - 2012/13) (gross)

Mobile: Includes caravans.

Other: Anything not falling into the other three categories and is predominantly accommodation for Gypsy / Traveller and Travelling Showpeople.

# Completions by source (2002/03 - 2012/13) (gross)

Conversions are existing houses and flats to new houses and flats

Change of use are changes of use of any other buildings to houses and flats e.g. agricultural barns, offices, shops, former industrial buildings.

# Completions by number of bedrooms (2002/03 - 2012/13) (gross)



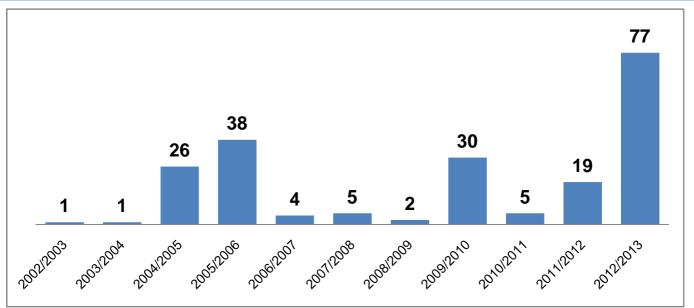
Profiles produced by The Corporate Research Team, South Gloucestershire Council. September 2013 Data collated by Strategic Planning Policy & Specialist Advice Team.

# Parish of: Hanham Abbots

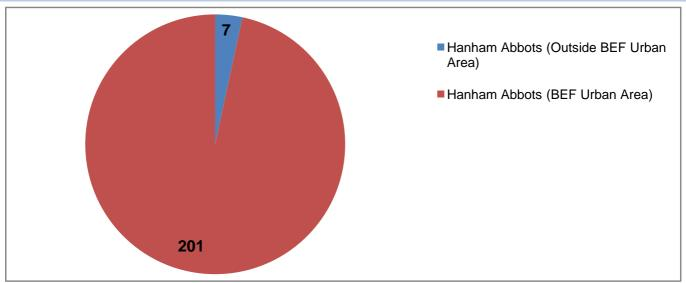
Total dwelling completions - 11 year period (2002/03 - 2012/13)

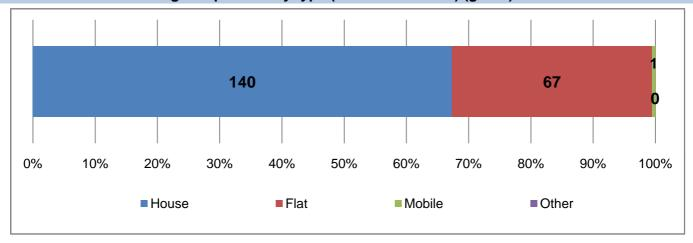
New homes built (gross):	208
Losses (through demolition or conversion):	7
Total new homes (net):	201

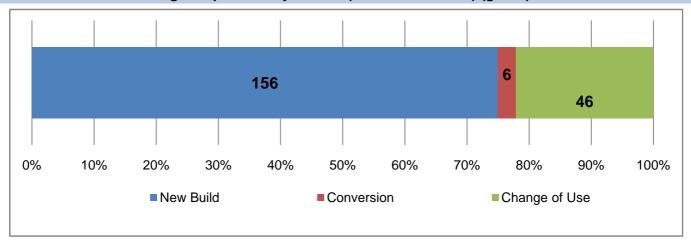
# Annual dwelling completions - trend (2002/03 - 2012/13) (gross)



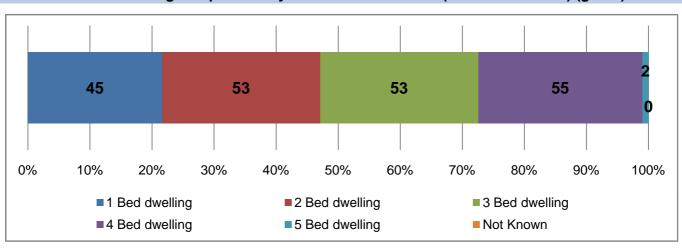
# Dwelling completions - 11 year period (2002/03 - 2012/13) - by policy area (gross)







#### Number of dwelling completions by number of bedrooms (2002/03 - 2012/13) (gross)



#### **Notes**

Profiles produced by The Corporate Research Team, South Gloucestershire Council. September 2013 Data collated by Strategic Planning Policy & Specialist Advice Team.

#### Completions - 11 year period (2002/03 - 2012/13) - by policy area (gross)

Policy areas as defined by South Gloucestershire Local Plan 2006.

# Completions by type (2002/03 - 2012/13) (gross)

Mobile: Includes caravans.

Other: Anything not falling into the other three categories and is predominantly accommodation for Gypsy / Traveller and Travelling Showpeople.

# Completions by source (2002/03 - 2012/13) (gross)

Conversions are existing houses and flats to new houses and flats

Change of use are changes of use of any other buildings to houses and flats e.g. agricultural barns, offices, shops, former industrial buildings.

#### Completions by number of bedrooms (2002/03 - 2012/13) (gross)



Profiles produced by The Corporate Research Team, South Gloucestershire Council. September 2013 Data collated by Strategic Planning Policy & Specialist Advice Team.

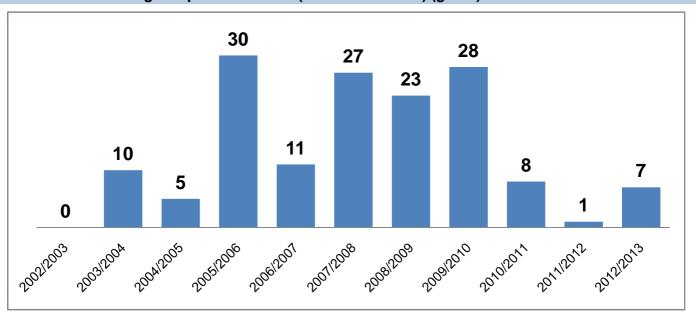
#### Parish of:

Hanham

# Total dwelling completions - 11 year period (2002/03 - 2012/13)

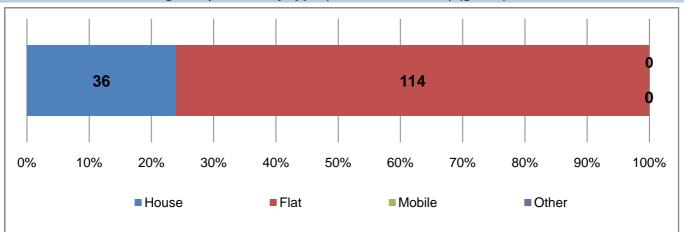
New homes built (gross):	150
Losses (through demolition or conversion):	22
Total new homes (net):	128

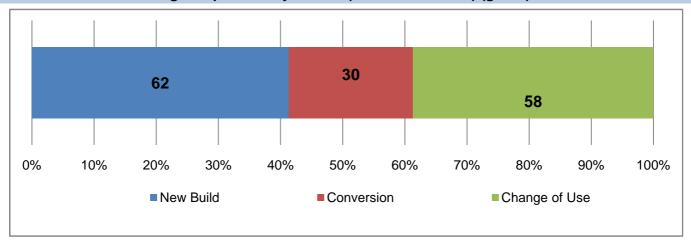
# Annual dwelling completions - trend (2002/03 - 2012/13) (gross)



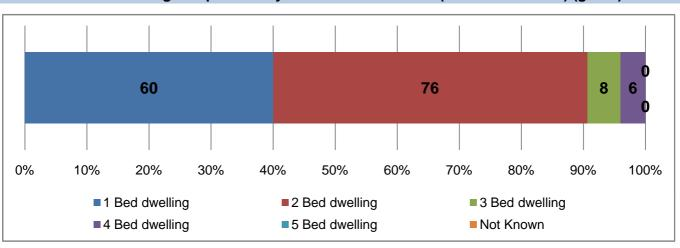
# Dwelling completions - 11 year period (2002/03 - 2012/13) - by policy area (gross)

No sub-policy areas within this area





#### Number of dwelling completions by number of bedrooms (2002/03 - 2012/13) (gross)



#### **Notes**

Profiles produced by The Corporate Research Team, South Gloucestershire Council. September 2013 Data collated by Strategic Planning Policy & Specialist Advice Team.

#### Completions - 11 year period (2002/03 - 2012/13) - by policy area (gross)

Policy areas as defined by South Gloucestershire Local Plan 2006.

# Completions by type (2002/03 - 2012/13) (gross)

Mobile: Includes caravans.

Other: Anything not falling into the other three categories and is predominantly accommodation for Gypsy / Traveller and Travelling Showpeople.

# Completions by source (2002/03 - 2012/13) (gross)

Conversions are existing houses and flats to new houses and flats

Change of use are changes of use of any other buildings to houses and flats e.g. agricultural barns, offices, shops, former industrial buildings.

#### Completions by number of bedrooms (2002/03 - 2012/13) (gross)



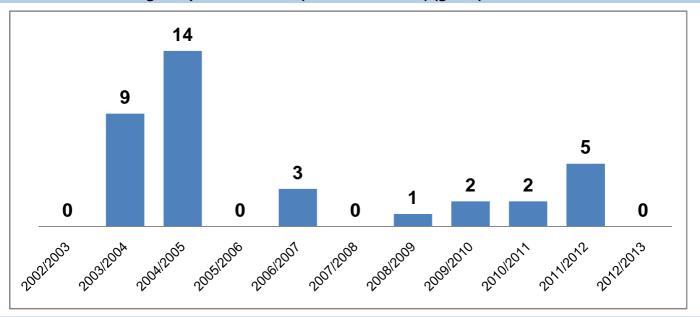
Profiles produced by The Corporate Research Team, South Gloucestershire Council. September 2013 Data collated by Strategic Planning Policy & Specialist Advice Team.

# Parish of: | Hawkesbury Upton

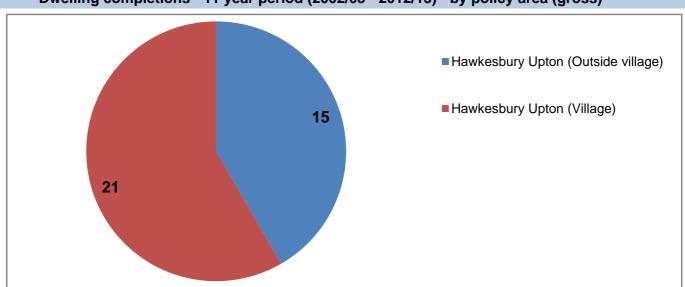
Total dwelling completions - 11 year period (2002/03 - 2012/13)

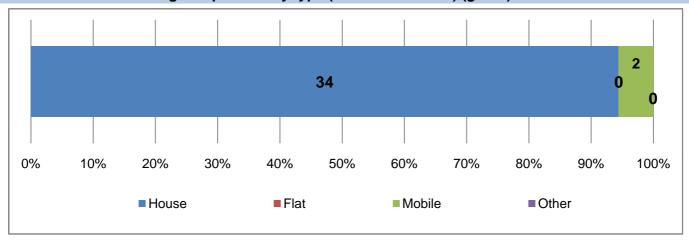
New homes built (gross):	36
Losses (through demolition or conversion):	6
Total new homes (net):	30

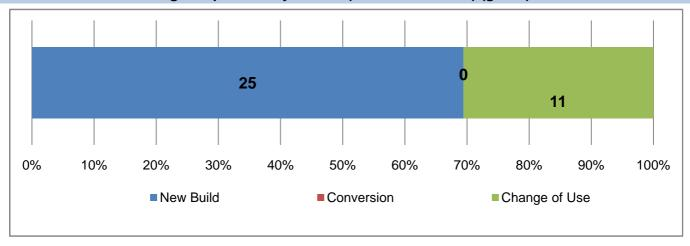
# Annual dwelling completions - trend (2002/03 - 2012/13) (gross)



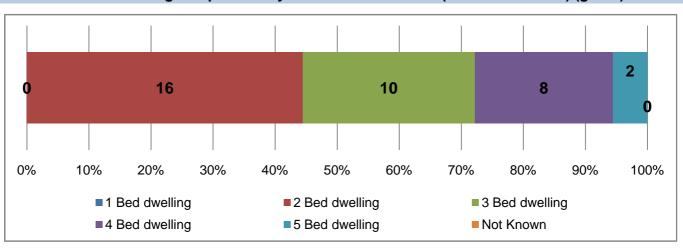
# Dwelling completions - 11 year period (2002/03 - 2012/13) - by policy area (gross)







#### Number of dwelling completions by number of bedrooms (2002/03 - 2012/13) (gross)



#### **Notes**

Profiles produced by The Corporate Research Team, South Gloucestershire Council. September 2013 Data collated by Strategic Planning Policy & Specialist Advice Team.

#### Completions - 11 year period (2002/03 - 2012/13) - by policy area (gross)

Policy areas as defined by South Gloucestershire Local Plan 2006.

# Completions by type (2002/03 - 2012/13) (gross)

Mobile: Includes caravans.

Other: Anything not falling into the other three categories and is predominantly accommodation for Gypsy / Traveller and Travelling Showpeople.

#### Completions by source (2002/03 - 2012/13) (gross)

Conversions are existing houses and flats to new houses and flats

Change of use are changes of use of any other buildings to houses and flats e.g. agricultural barns, offices, shops, former industrial buildings.

# Completions by number of bedrooms (2002/03 - 2012/13) (gross)



Profiles produced by The Corporate Research Team, South Gloucestershire Council. September 2013 Data collated by Strategic Planning Policy & Specialist Advice Team.

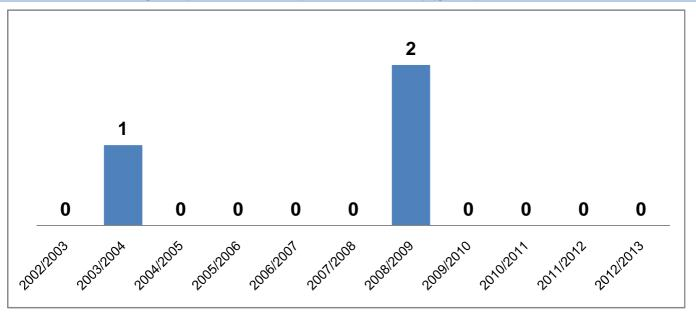
Parish of:

Hill

# Total dwelling completions - 11 year period (2002/03 - 2012/13)

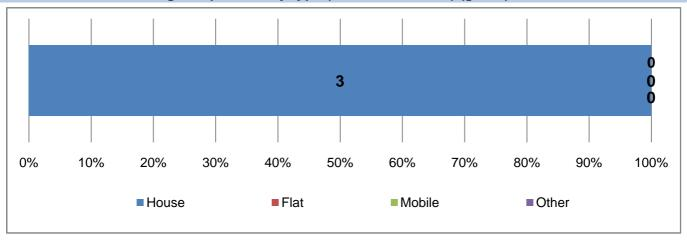
New homes built (gross):	3
Losses (through demolition or conversion):	0
Total new homes (net):	3

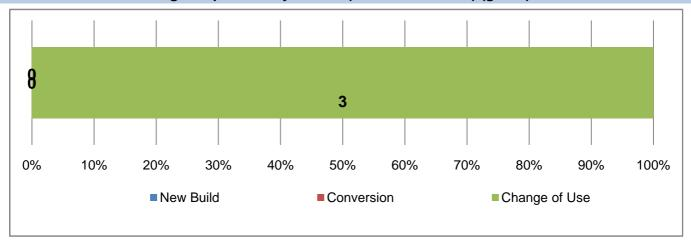
#### Annual dwelling completions - trend (2002/03 - 2012/13) (gross)



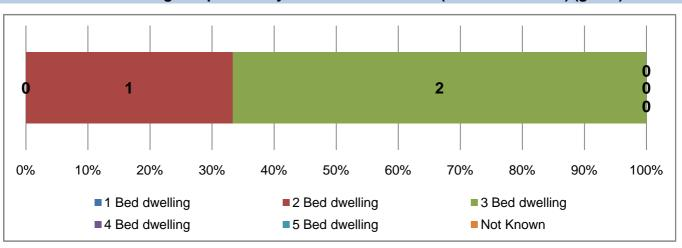
# Dwelling completions - 11 year period (2002/03 - 2012/13) - by policy area (gross)

No sub-policy areas within this area





#### Number of dwelling completions by number of bedrooms (2002/03 - 2012/13) (gross)



#### **Notes**

Profiles produced by The Corporate Research Team, South Gloucestershire Council. September 2013 Data collated by Strategic Planning Policy & Specialist Advice Team.

#### Completions - 11 year period (2002/03 - 2012/13) - by policy area (gross)

Policy areas as defined by South Gloucestershire Local Plan 2006.

# Completions by type (2002/03 - 2012/13) (gross)

Mobile: Includes caravans.

Other: Anything not falling into the other three categories and is predominantly accommodation for Gypsy / Traveller and Travelling Showpeople.

# Completions by source (2002/03 - 2012/13) (gross)

Conversions are existing houses and flats to new houses and flats

Change of use are changes of use of any other buildings to houses and flats e.g. agricultural barns, offices, shops, former industrial buildings.

#### Completions by number of bedrooms (2002/03 - 2012/13) (gross)



Profiles produced by The Corporate Research Team, South Gloucestershire Council. September 2013 Data collated by Strategic Planning Policy & Specialist Advice Team.

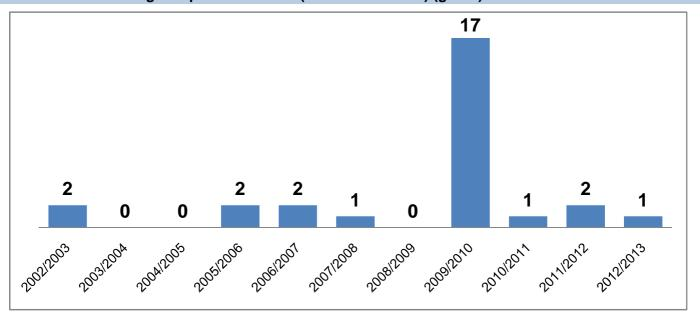
#### Parish of:

**Horton** 

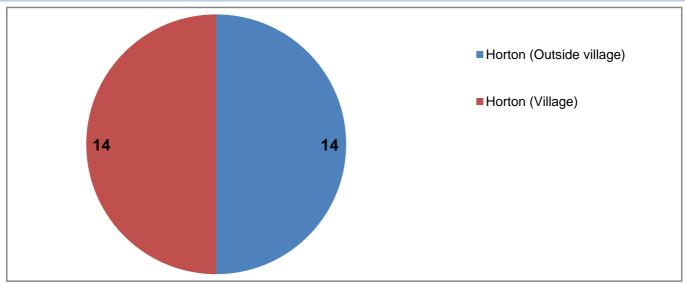
# Total dwelling completions - 11 year period (2002/03 - 2012/13)

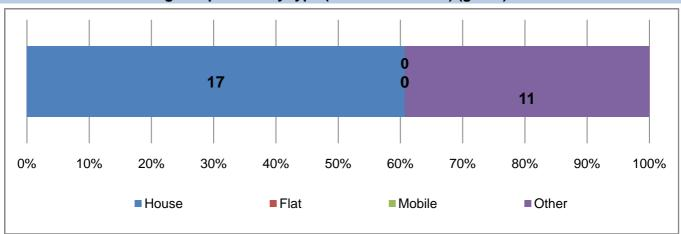
New homes built (gross):	28
Losses (through demolition or conversion):	2
Total new homes (net):	26

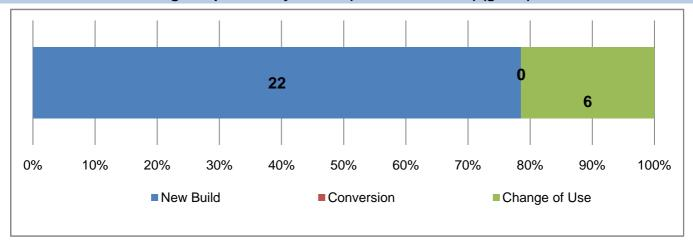
# Annual dwelling completions - trend (2002/03 - 2012/13) (gross)



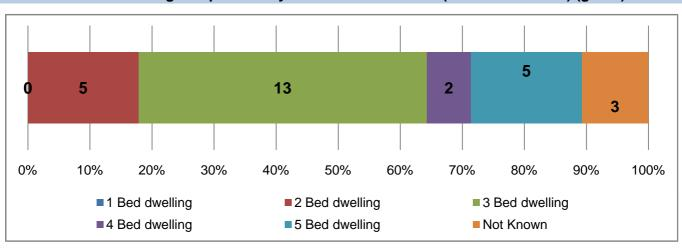
# Dwelling completions - 11 year period (2002/03 - 2012/13) - by policy area (gross)







#### Number of dwelling completions by number of bedrooms (2002/03 - 2012/13) (gross)



#### **Notes**

Profiles produced by The Corporate Research Team, South Gloucestershire Council. September 2013 Data collated by Strategic Planning Policy & Specialist Advice Team.

#### Completions - 11 year period (2002/03 - 2012/13) - by policy area (gross)

Policy areas as defined by South Gloucestershire Local Plan 2006.

# Completions by type (2002/03 - 2012/13) (gross)

Mobile: Includes caravans.

Other: Anything not falling into the other three categories and is predominantly accommodation for Gypsy / Traveller and Travelling Showpeople.

# Completions by source (2002/03 - 2012/13) (gross)

Conversions are existing houses and flats to new houses and flats

Change of use are changes of use of any other buildings to houses and flats e.g. agricultural barns, offices, shops, former industrial buildings.

#### Completions by number of bedrooms (2002/03 - 2012/13) (gross)



Profiles produced by The Corporate Research Team, South Gloucestershire Council. September 2013 Data collated by Strategic Planning Policy & Specialist Advice Team.

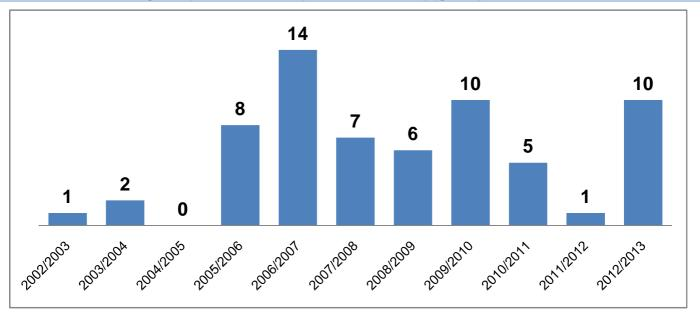
#### Parish of:

**Iron Acton** 

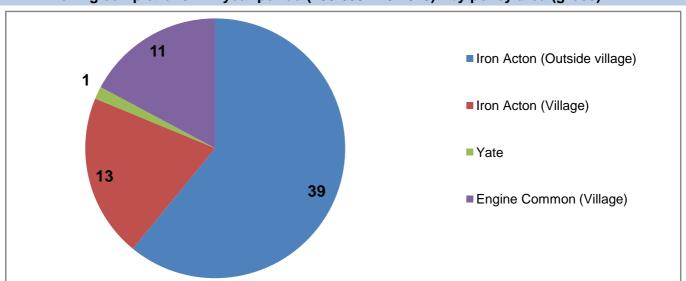
# Total dwelling completions - 11 year period (2002/03 - 2012/13)

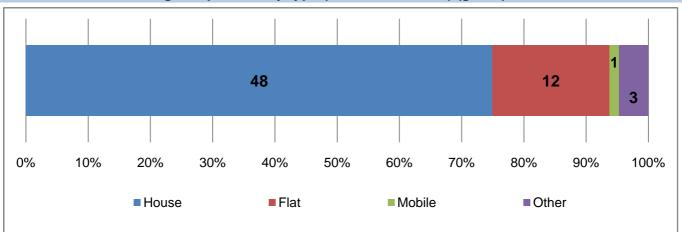
New homes built (gross):	64
Losses (through demolition or conversion):	12
Total new homes (net):	52

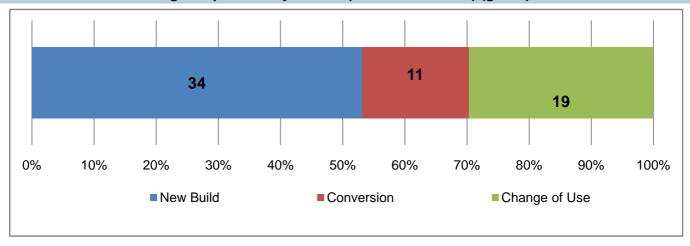
#### Annual dwelling completions - trend (2002/03 - 2012/13) (gross)



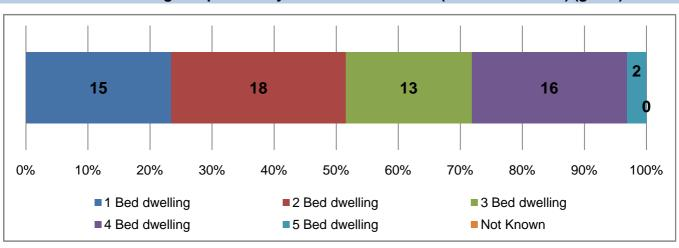
# Dwelling completions - 11 year period (2002/03 - 2012/13) - by policy area (gross)







#### Number of dwelling completions by number of bedrooms (2002/03 - 2012/13) (gross)



#### **Notes**

Profiles produced by The Corporate Research Team, South Gloucestershire Council. September 2013 Data collated by Strategic Planning Policy & Specialist Advice Team.

#### Completions - 11 year period (2002/03 - 2012/13) - by policy area (gross)

Policy areas as defined by South Gloucestershire Local Plan 2006.

# Completions by type (2002/03 - 2012/13) (gross)

Mobile: Includes caravans.

Other: Anything not falling into the other three categories and is predominantly accommodation for Gypsy / Traveller and Travelling Showpeople.

# Completions by source (2002/03 - 2012/13) (gross)

Conversions are existing houses and flats to new houses and flats

Change of use are changes of use of any other buildings to houses and flats e.g. agricultural barns, offices, shops, former industrial buildings.

#### Completions by number of bedrooms (2002/03 - 2012/13) (gross)



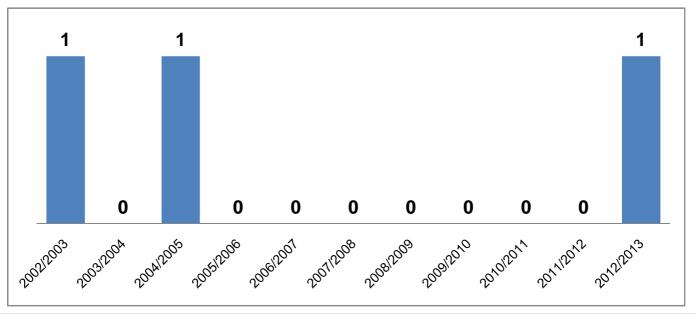
Profiles produced by The Corporate Research Team, South Gloucestershire Council. September 2013 Data collated by Strategic Planning Policy & Specialist Advice Team.

# Parish of: Little Sodbury


Total dwelling completions - 11 year period (2002/03 - 2012/13)

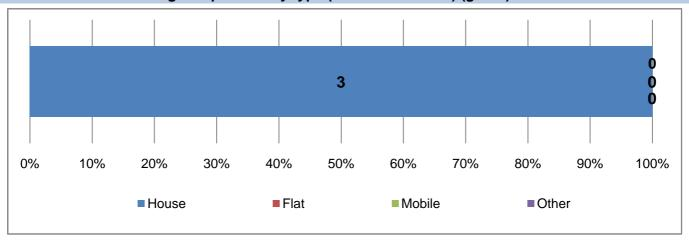
New homes built (gross):	3
Losses (through demolition or conversion):	1
Total new homes (net):	2

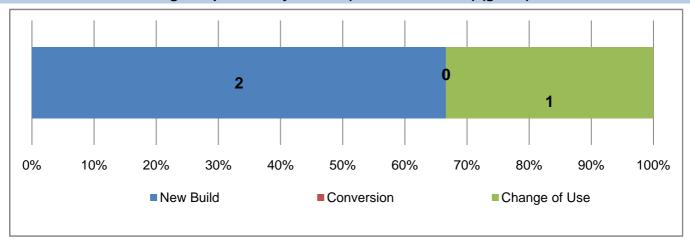
# Annual dwelling completions - trend (2002/03 - 2012/13) (gross)



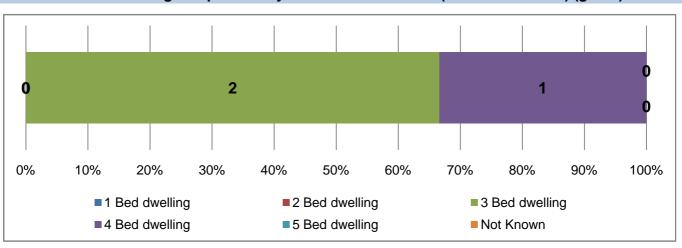
# Dwelling completions - 11 year period (2002/03 - 2012/13) - by policy area (gross)







#### Number of dwelling completions by number of bedrooms (2002/03 - 2012/13) (gross)



#### **Notes**

Profiles produced by The Corporate Research Team, South Gloucestershire Council. September 2013 Data collated by Strategic Planning Policy & Specialist Advice Team.

#### Completions - 11 year period (2002/03 - 2012/13) - by policy area (gross)

Policy areas as defined by South Gloucestershire Local Plan 2006.

#### Completions by type (2002/03 - 2012/13) (gross)

Mobile: Includes caravans.

Other: Anything not falling into the other three categories and is predominantly accommodation for Gypsy / Traveller and Travelling Showpeople.

#### Completions by source (2002/03 - 2012/13) (gross)

Conversions are existing houses and flats to new houses and flats

Change of use are changes of use of any other buildings to houses and flats e.g. agricultural barns, offices, shops, former industrial buildings.

# Completions by number of bedrooms (2002/03 - 2012/13) (gross)



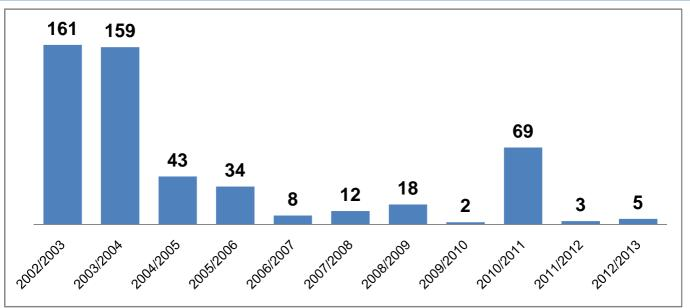
Profiles produced by The Corporate Research Team, South Gloucestershire Council. September 2013 Data collated by Strategic Planning Policy & Specialist Advice Team.

# Parish of: Mangotsfield Rural

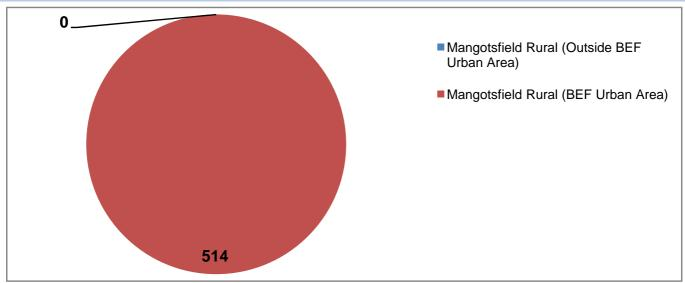
Total dwelling completions - 11 year period (2002/03 - 2012/13)

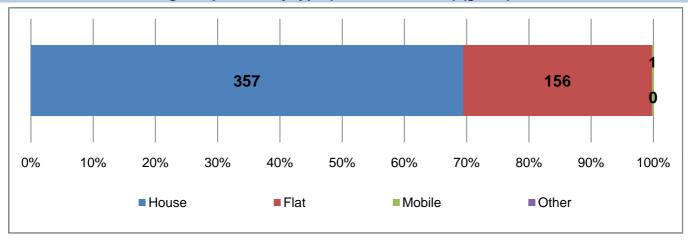
New homes built (gross):	514
Losses (through demolition or conversion):	19
Total new homes (net):	495

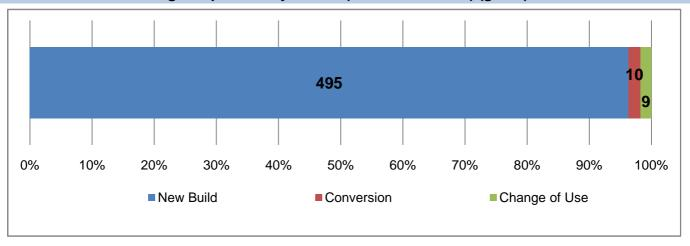
# Annual dwelling completions - trend (2002/03 - 2012/13) (gross)



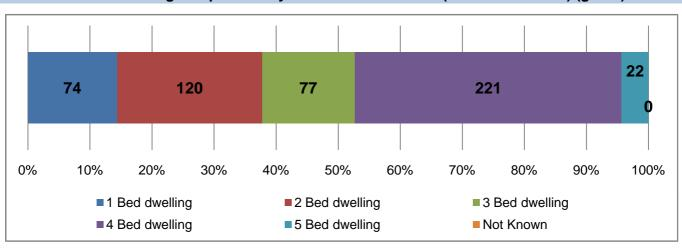
# Dwelling completions - 11 year period (2002/03 - 2012/13) - by policy area (gross)







#### Number of dwelling completions by number of bedrooms (2002/03 - 2012/13) (gross)



#### **Notes**

Profiles produced by The Corporate Research Team, South Gloucestershire Council. September 2013 Data collated by Strategic Planning Policy & Specialist Advice Team.

#### Completions - 11 year period (2002/03 - 2012/13) - by policy area (gross)

Policy areas as defined by South Gloucestershire Local Plan 2006.

# Completions by type (2002/03 - 2012/13) (gross)

Mobile: Includes caravans.

Other: Anything not falling into the other three categories and is predominantly accommodation for Gypsy / Traveller and Travelling Showpeople.

# Completions by source (2002/03 - 2012/13) (gross)

Conversions are existing houses and flats to new houses and flats

Change of use are changes of use of any other buildings to houses and flats e.g. agricultural barns, offices, shops, former industrial buildings.

# Completions by number of bedrooms (2002/03 - 2012/13) (gross)



Profiles produced by The Corporate Research Team, South Gloucestershire Council. September 2013 Data collated by Strategic Planning Policy & Specialist Advice Team.

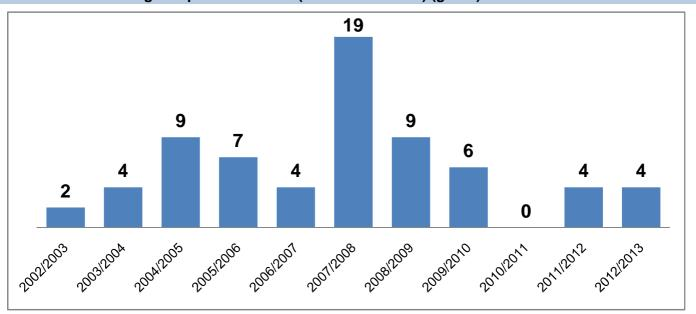
#### Parish of:

Marshfield

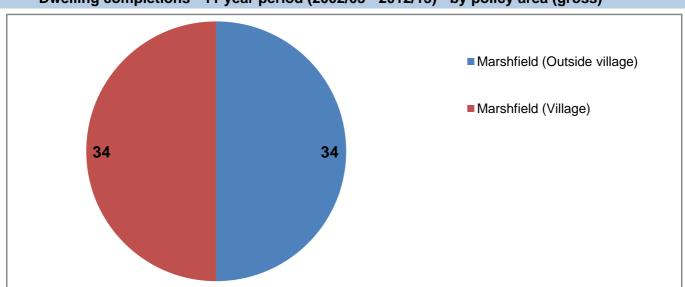
# Total dwelling completions - 11 year period (2002/03 - 2012/13)

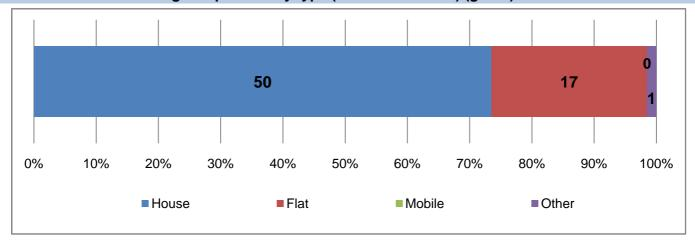
New homes built (gross):	68
Losses (through demolition or conversion):	4
Total new homes (net):	64

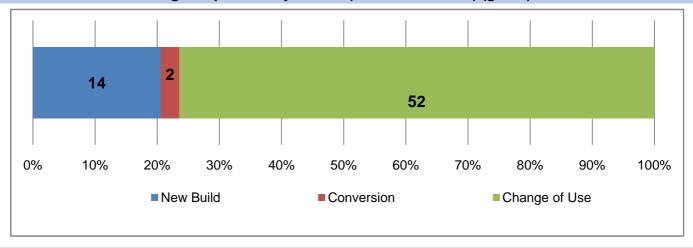
# Annual dwelling completions - trend (2002/03 - 2012/13) (gross)



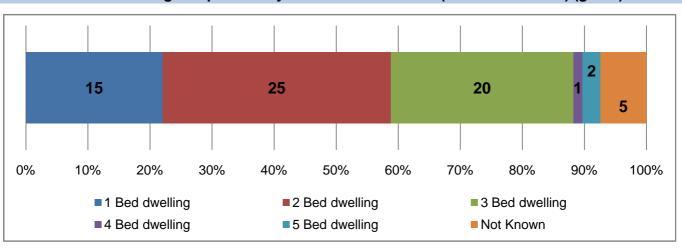
# Dwelling completions - 11 year period (2002/03 - 2012/13) - by policy area (gross)







#### Number of dwelling completions by number of bedrooms (2002/03 - 2012/13) (gross)



#### **Notes**

Profiles produced by The Corporate Research Team, South Gloucestershire Council. September 2013 Data collated by Strategic Planning Policy & Specialist Advice Team.

#### Completions - 11 year period (2002/03 - 2012/13) - by policy area (gross)

Policy areas as defined by South Gloucestershire Local Plan 2006.

#### Completions by type (2002/03 - 2012/13) (gross)

Mobile: Includes caravans.

Other: Anything not falling into the other three categories and is predominantly accommodation for Gypsy / Traveller and Travelling Showpeople.

#### Completions by source (2002/03 - 2012/13) (gross)

Conversions are existing houses and flats to new houses and flats

Change of use are changes of use of any other buildings to houses and flats e.g. agricultural barns, offices, shops, former industrial buildings.

# Completions by number of bedrooms (2002/03 - 2012/13) (gross)



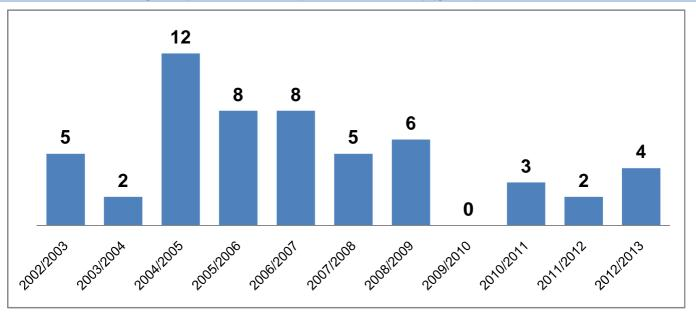
Profiles produced by The Corporate Research Team, South Gloucestershire Council. September 2013 Data collated by Strategic Planning Policy & Specialist Advice Team.

# Parish of: Oldbury on Severn

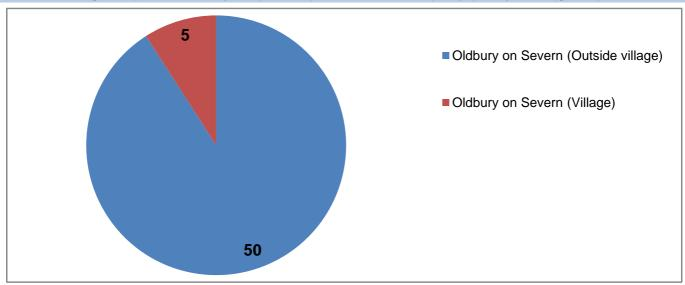
Total dwelling completions - 11 year period (2002/03 - 2012/13)

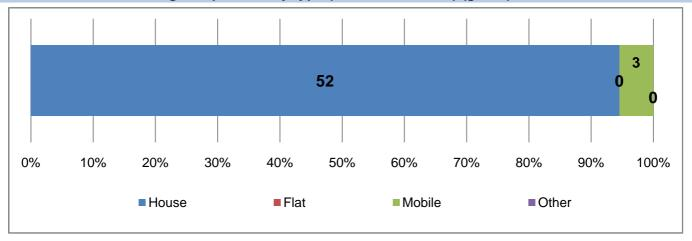
New homes built (gross):	55
Losses (through demolition or conversion):	8
Total new homes (net):	47

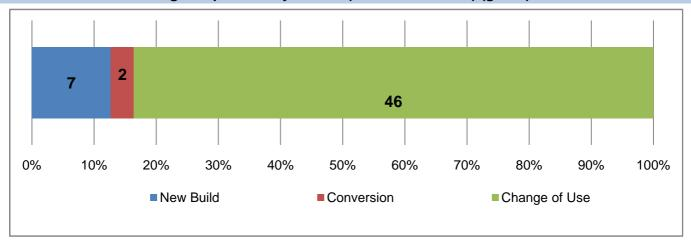
#### Annual dwelling completions - trend (2002/03 - 2012/13) (gross)



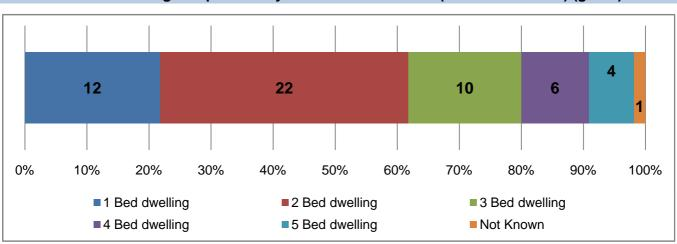
# Dwelling completions - 11 year period (2002/03 - 2012/13) - by policy area (gross)







#### Number of dwelling completions by number of bedrooms (2002/03 - 2012/13) (gross)



#### **Notes**

Profiles produced by The Corporate Research Team, South Gloucestershire Council. September 2013 Data collated by Strategic Planning Policy & Specialist Advice Team.

#### Completions - 11 year period (2002/03 - 2012/13) - by policy area (gross)

Policy areas as defined by South Gloucestershire Local Plan 2006.

#### Completions by type (2002/03 - 2012/13) (gross)

Mobile: Includes caravans.

Other: Anything not falling into the other three categories and is predominantly accommodation for Gypsy / Traveller and Travelling Showpeople.

# Completions by source (2002/03 - 2012/13) (gross)

Conversions are existing houses and flats to new houses and flats

Change of use are changes of use of any other buildings to houses and flats e.g. agricultural barns, offices, shops, former industrial buildings.

#### Completions by number of bedrooms (2002/03 - 2012/13) (gross)



Profiles produced by The Corporate Research Team, South Gloucestershire Council. September 2013 Data collated by Strategic Planning Policy & Specialist Advice Team.

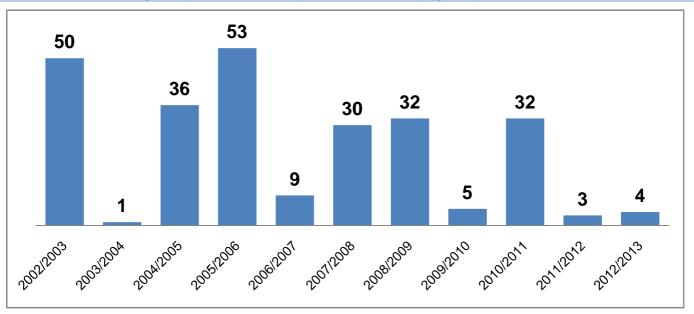
Parish of:

**Oldland** 

Total dwelling completions - 11 year period (2002/03 - 2012/13)

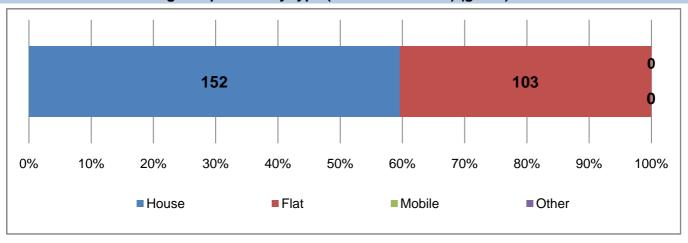
New homes built (gross):	255
Losses (through demolition or conversion):	51
Total new homes (net):	204

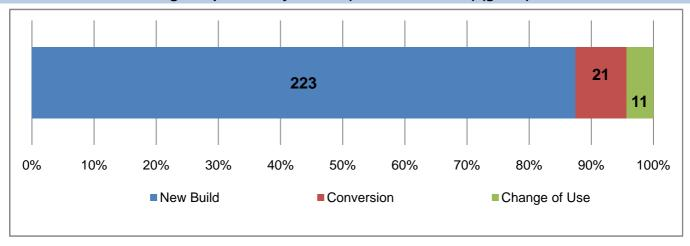
#### Annual dwelling completions - trend (2002/03 - 2012/13) (gross)



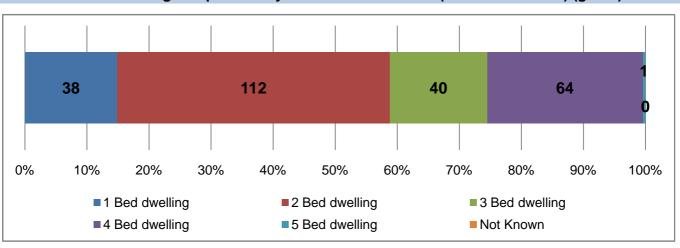
# Dwelling completions - 11 year period (2002/03 - 2012/13) - by policy area (gross)

No sub-policy areas within this area





#### Number of dwelling completions by number of bedrooms (2002/03 - 2012/13) (gross)



#### **Notes**

Profiles produced by The Corporate Research Team, South Gloucestershire Council. September 2013 Data collated by Strategic Planning Policy & Specialist Advice Team.

#### Completions - 11 year period (2002/03 - 2012/13) - by policy area (gross)

Policy areas as defined by South Gloucestershire Local Plan 2006.

# Completions by type (2002/03 - 2012/13) (gross)

Mobile: Includes caravans.

Other: Anything not falling into the other three categories and is predominantly accommodation for Gypsy / Traveller and Travelling Showpeople.

# Completions by source (2002/03 - 2012/13) (gross)

Conversions are existing houses and flats to new houses and flats

Change of use are changes of use of any other buildings to houses and flats e.g. agricultural barns, offices, shops, former industrial buildings.

#### Completions by number of bedrooms (2002/03 - 2012/13) (gross)



Profiles produced by The Corporate Research Team, South Gloucestershire Council. September 2013 Data collated by Strategic Planning Policy & Specialist Advice Team.

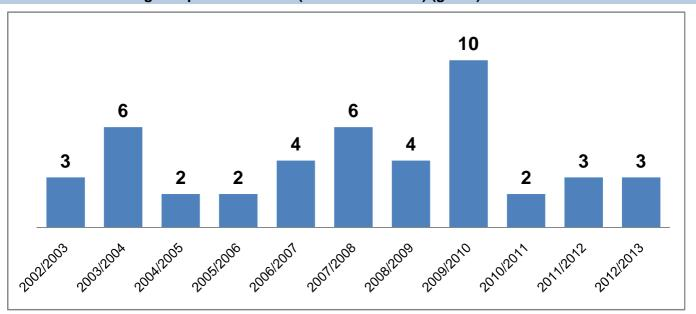
#### Parish of:

**Olveston** 

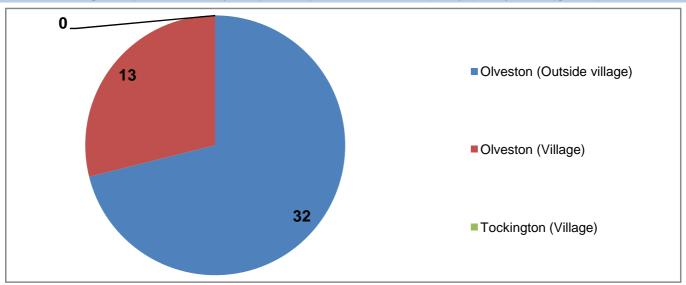
# Total dwelling completions - 11 year period (2002/03 - 2012/13)

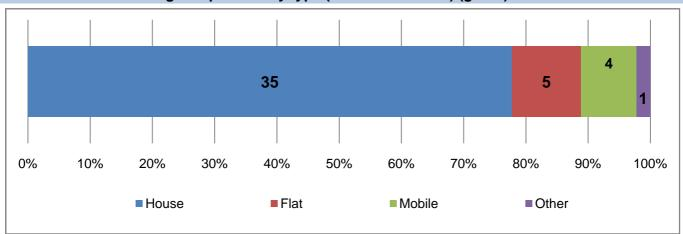
New homes built (gross):	45
Losses (through demolition or conversion):	5
Total new homes (net):	40

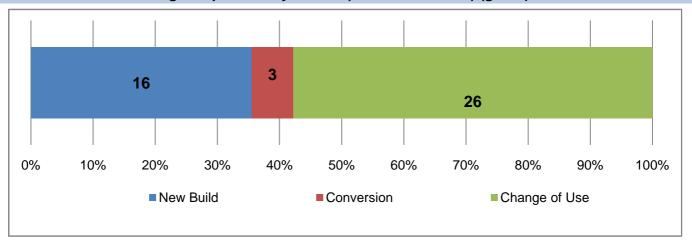
# Annual dwelling completions - trend (2002/03 - 2012/13) (gross)



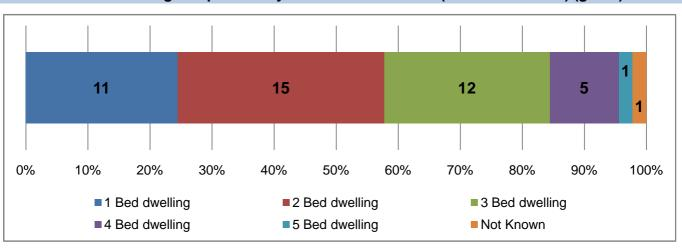
# Dwelling completions - 11 year period (2002/03 - 2012/13) - by policy area (gross)







#### Number of dwelling completions by number of bedrooms (2002/03 - 2012/13) (gross)



#### **Notes**

Profiles produced by The Corporate Research Team, South Gloucestershire Council. September 2013 Data collated by Strategic Planning Policy & Specialist Advice Team.

#### Completions - 11 year period (2002/03 - 2012/13) - by policy area (gross)

Policy areas as defined by South Gloucestershire Local Plan 2006.

# Completions by type (2002/03 - 2012/13) (gross)

Mobile: Includes caravans.

Other: Anything not falling into the other three categories and is predominantly accommodation for Gypsy / Traveller and Travelling Showpeople.

# Completions by source (2002/03 - 2012/13) (gross)

Conversions are existing houses and flats to new houses and flats

Change of use are changes of use of any other buildings to houses and flats e.g. agricultural barns, offices, shops, former industrial buildings.

# Completions by number of bedrooms (2002/03 - 2012/13) (gross)



Profiles produced by The Corporate Research Team, South Gloucestershire Council. September 2013 Data collated by Strategic Planning Policy & Specialist Advice Team.

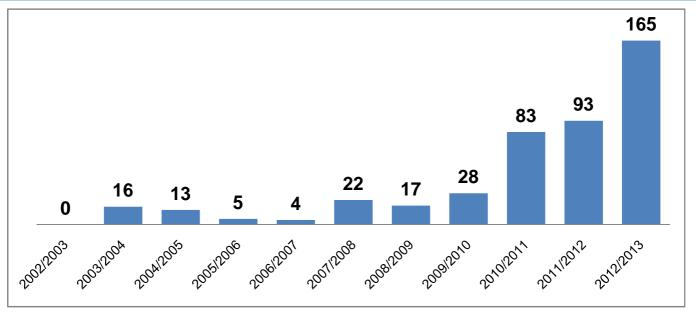
#### Parish of:

**Patchway** 

# Total dwelling completions - 11 year period (2002/03 - 2012/13)

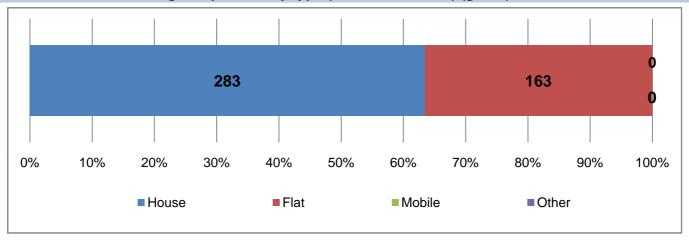
New homes built (gross):	446
Losses (through demolition or conversion):	40
Total new homes (net):	406

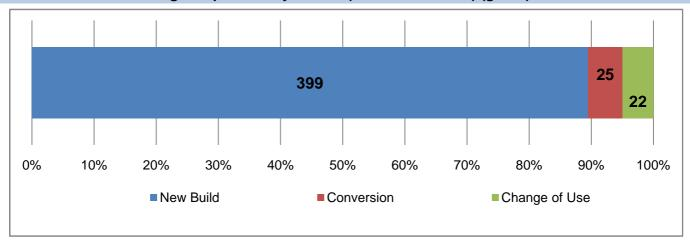
# Annual dwelling completions - trend (2002/03 - 2012/13) (gross)



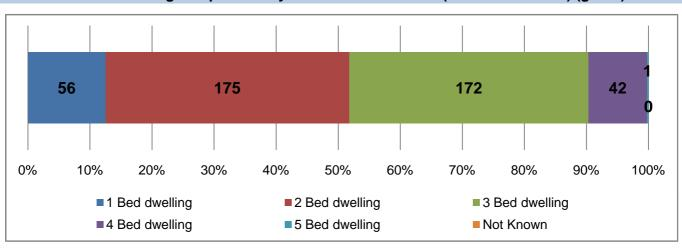
# Dwelling completions - 11 year period (2002/03 - 2012/13) - by policy area (gross)

No sub-policy areas within this area





#### Number of dwelling completions by number of bedrooms (2002/03 - 2012/13) (gross)



#### **Notes**

Profiles produced by The Corporate Research Team, South Gloucestershire Council. September 2013 Data collated by Strategic Planning Policy & Specialist Advice Team.

#### Completions - 11 year period (2002/03 - 2012/13) - by policy area (gross)

Policy areas as defined by South Gloucestershire Local Plan 2006.

#### Completions by type (2002/03 - 2012/13) (gross)

Mobile: Includes caravans.

Other: Anything not falling into the other three categories and is predominantly accommodation for Gypsy / Traveller and Travelling Showpeople.

# Completions by source (2002/03 - 2012/13) (gross)

Conversions are existing houses and flats to new houses and flats

Change of use are changes of use of any other buildings to houses and flats e.g. agricultural barns, offices, shops, former industrial buildings.

#### Completions by number of bedrooms (2002/03 - 2012/13) (gross)



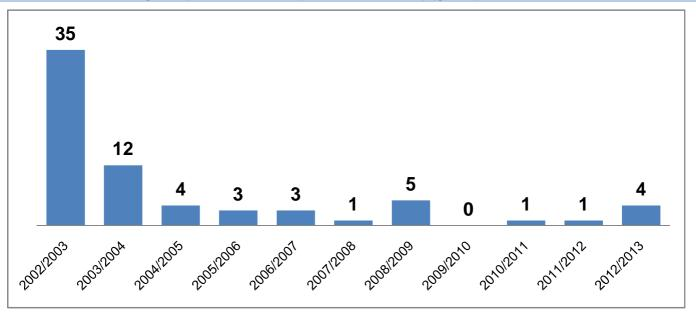
Profiles produced by The Corporate Research Team, South Gloucestershire Council. September 2013 Data collated by Strategic Planning Policy & Specialist Advice Team.

# Parish of: | Pilning & Severn Beach

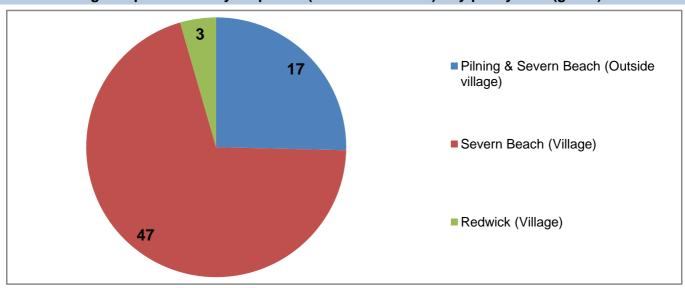
# Total dwelling completions - 11 year period (2002/03 - 2012/13)

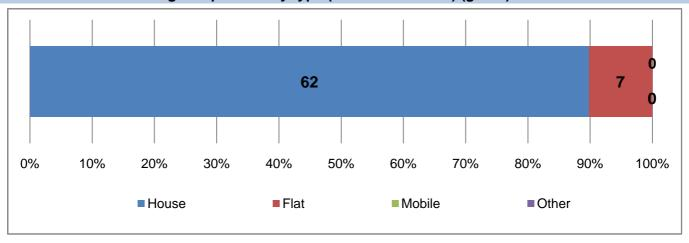
New homes built (gross):	69
Losses (through demolition or conversion):	13
Total new homes (net):	56

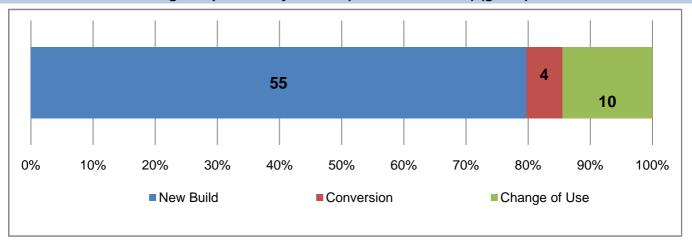
#### Annual dwelling completions - trend (2002/03 - 2012/13) (gross)



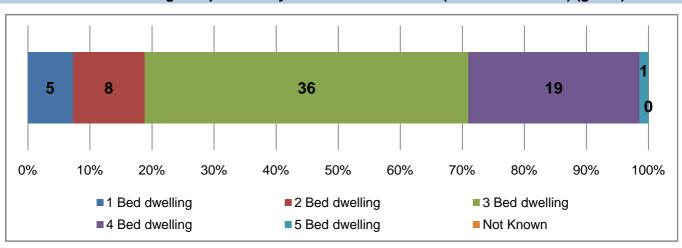
# Dwelling completions - 11 year period (2002/03 - 2012/13) - by policy area (gross)







#### Number of dwelling completions by number of bedrooms (2002/03 - 2012/13) (gross)



#### **Notes**

Profiles produced by The Corporate Research Team, South Gloucestershire Council. September 2013 Data collated by Strategic Planning Policy & Specialist Advice Team.

#### Completions - 11 year period (2002/03 - 2012/13) - by policy area (gross)

Policy areas as defined by South Gloucestershire Local Plan 2006.

#### Completions by type (2002/03 - 2012/13) (gross)

Mobile: Includes caravans.

Other: Anything not falling into the other three categories and is predominantly accommodation for Gypsy / Traveller and Travelling Showpeople.

# Completions by source (2002/03 - 2012/13) (gross)

Conversions are existing houses and flats to new houses and flats

Change of use are changes of use of any other buildings to houses and flats e.g. agricultural barns, offices, shops, former industrial buildings.

#### Completions by number of bedrooms (2002/03 - 2012/13) (gross)



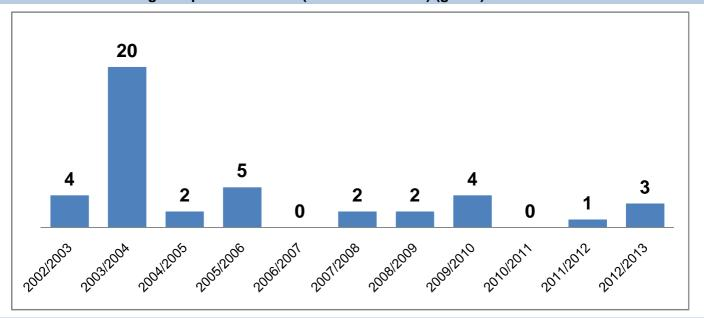
Profiles produced by The Corporate Research Team, South Gloucestershire Council. September 2013 Data collated by Strategic Planning Policy & Specialist Advice Team.

# Parish of: Pucklechurch

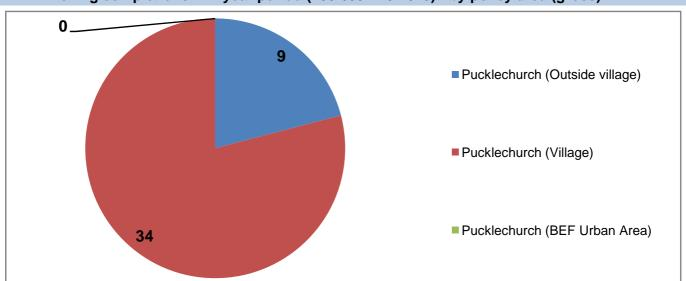
# Total dwelling completions - 11 year period (2002/03 - 2012/13)

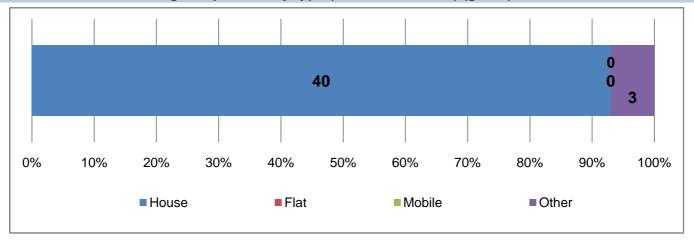
New homes built (gross):	43
Losses (through demolition or conversion):	21
Total new homes (net):	22

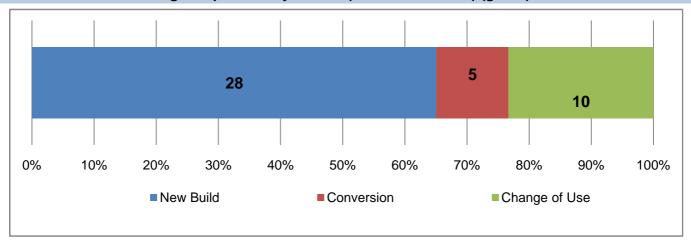
# Annual dwelling completions - trend (2002/03 - 2012/13) (gross)



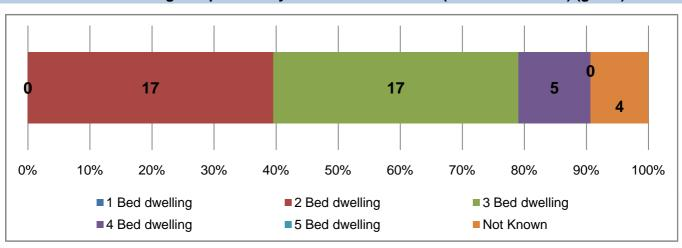
# Dwelling completions - 11 year period (2002/03 - 2012/13) - by policy area (gross)







#### Number of dwelling completions by number of bedrooms (2002/03 - 2012/13) (gross)



#### **Notes**

Profiles produced by The Corporate Research Team, South Gloucestershire Council. September 2013 Data collated by Strategic Planning Policy & Specialist Advice Team.

#### Completions - 11 year period (2002/03 - 2012/13) - by policy area (gross)

Policy areas as defined by South Gloucestershire Local Plan 2006.

#### Completions by type (2002/03 - 2012/13) (gross)

Mobile: Includes caravans.

Other: Anything not falling into the other three categories and is predominantly accommodation for Gypsy / Traveller and Travelling Showpeople.

# Completions by source (2002/03 - 2012/13) (gross)

Conversions are existing houses and flats to new houses and flats

Change of use are changes of use of any other buildings to houses and flats e.g. agricultural barns, offices, shops, former industrial buildings.

# Completions by number of bedrooms (2002/03 - 2012/13) (gross)



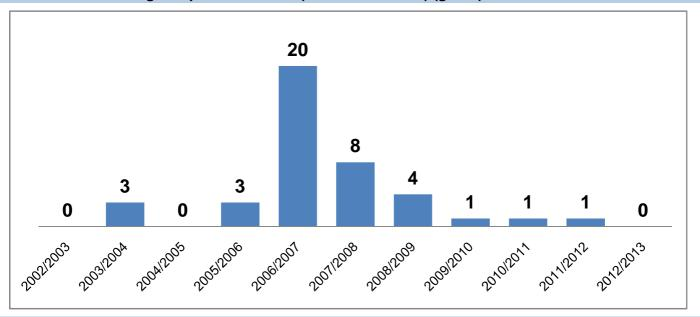
Profiles produced by The Corporate Research Team, South Gloucestershire Council. September 2013 Data collated by Strategic Planning Policy & Specialist Advice Team.

# Parish of: Rangeworthy

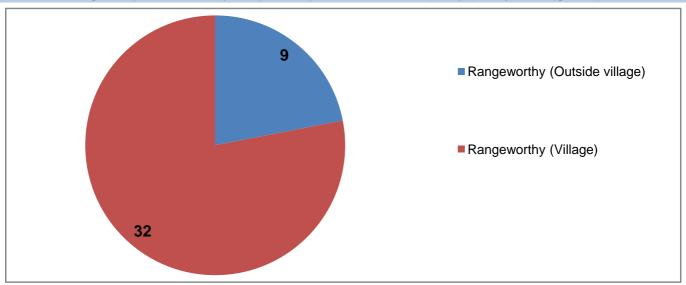
Total dwelling completions - 11 year period (2002/03 - 2012/13)

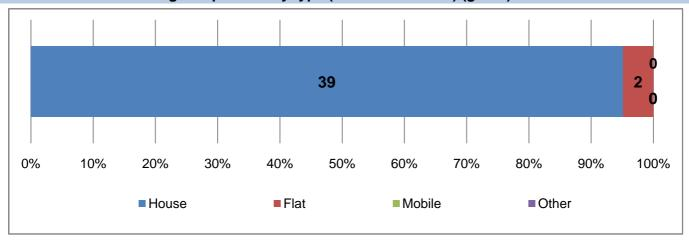
New homes built (gross):	41
Losses (through demolition or conversion):	3
Total new homes (net):	38

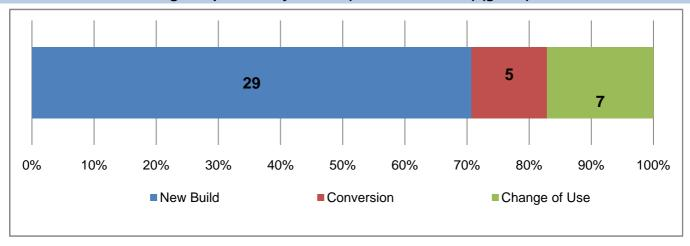
# Annual dwelling completions - trend (2002/03 - 2012/13) (gross)



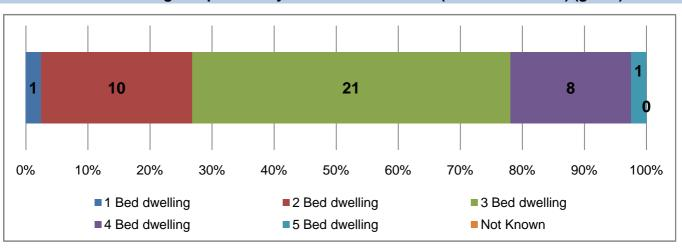
# Dwelling completions - 11 year period (2002/03 - 2012/13) - by policy area (gross)







#### Number of dwelling completions by number of bedrooms (2002/03 - 2012/13) (gross)



#### **Notes**

Profiles produced by The Corporate Research Team, South Gloucestershire Council. September 2013 Data collated by Strategic Planning Policy & Specialist Advice Team.

#### Completions - 11 year period (2002/03 - 2012/13) - by policy area (gross)

Policy areas as defined by South Gloucestershire Local Plan 2006.

#### Completions by type (2002/03 - 2012/13) (gross)

Mobile: Includes caravans.

Other: Anything not falling into the other three categories and is predominantly accommodation for Gypsy / Traveller and Travelling Showpeople.

# Completions by source (2002/03 - 2012/13) (gross)

Conversions are existing houses and flats to new houses and flats

Change of use are changes of use of any other buildings to houses and flats e.g. agricultural barns, offices, shops, former industrial buildings.

# Completions by number of bedrooms (2002/03 - 2012/13) (gross)



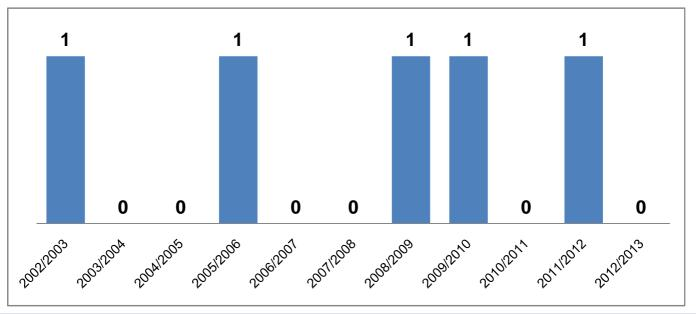
Profiles produced by The Corporate Research Team, South Gloucestershire Council. September 2013 Data collated by Strategic Planning Policy & Specialist Advice Team.

# Parish of: Rockhampton

Total dwelling completions - 11 year period (2002/03 - 2012/13)

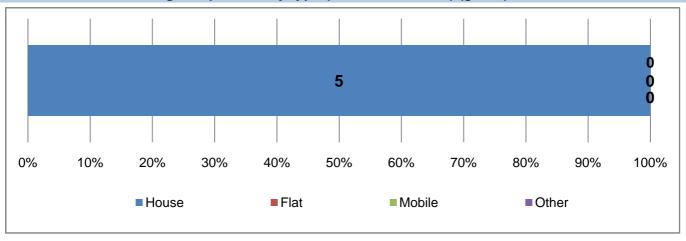
New homes built (gross):	5
Losses (through demolition or conversion):	0
Total new homes (net):	5

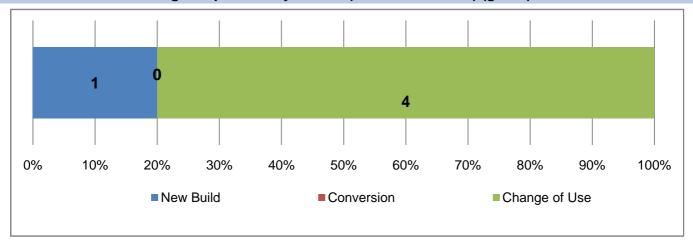
# Annual dwelling completions - trend (2002/03 - 2012/13) (gross)



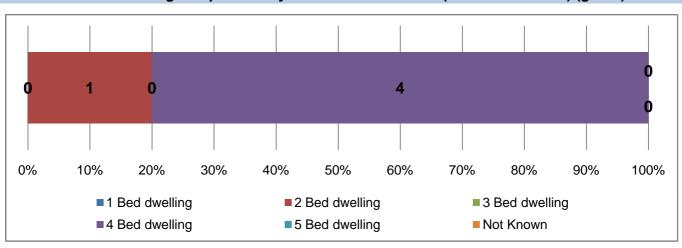
# Dwelling completions - 11 year period (2002/03 - 2012/13) - by policy area (gross)

No sub-policy areas within this area





#### Number of dwelling completions by number of bedrooms (2002/03 - 2012/13) (gross)



#### **Notes**

Profiles produced by The Corporate Research Team, South Gloucestershire Council. September 2013 Data collated by Strategic Planning Policy & Specialist Advice Team.

#### Completions - 11 year period (2002/03 - 2012/13) - by policy area (gross)

Policy areas as defined by South Gloucestershire Local Plan 2006.

# Completions by type (2002/03 - 2012/13) (gross)

Mobile: Includes caravans.

Other: Anything not falling into the other three categories and is predominantly accommodation for Gypsy / Traveller and Travelling Showpeople.

# Completions by source (2002/03 - 2012/13) (gross)

Conversions are existing houses and flats to new houses and flats

Change of use are changes of use of any other buildings to houses and flats e.g. agricultural barns, offices, shops, former industrial buildings.

#### Completions by number of bedrooms (2002/03 - 2012/13) (gross)



Profiles produced by The Corporate Research Team, South Gloucestershire Council. September 2013 Data collated by Strategic Planning Policy & Specialist Advice Team.

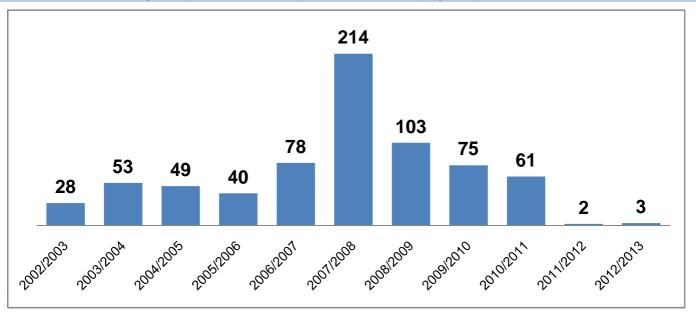
Parish of:

Siston

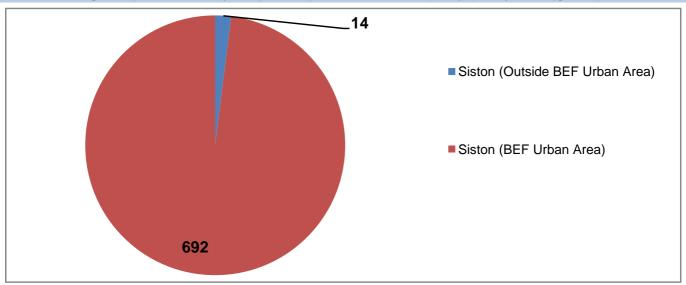
# Total dwelling completions - 11 year period (2002/03 - 2012/13)

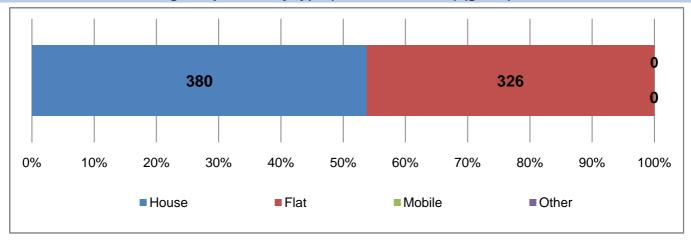
New homes built (gross):	706
Losses (through demolition or conversion):	7
Total new homes (net):	699

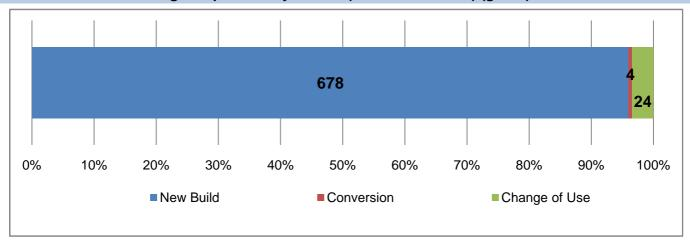
#### Annual dwelling completions - trend (2002/03 - 2012/13) (gross)



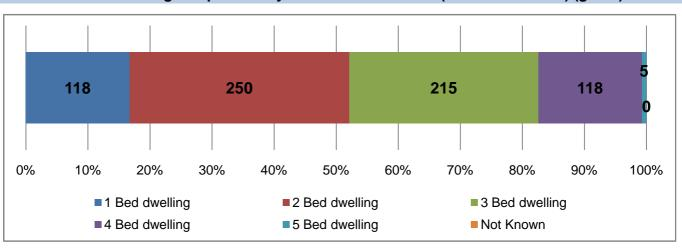
# Dwelling completions - 11 year period (2002/03 - 2012/13) - by policy area (gross)







#### Number of dwelling completions by number of bedrooms (2002/03 - 2012/13) (gross)



#### **Notes**

Profiles produced by The Corporate Research Team, South Gloucestershire Council. September 2013 Data collated by Strategic Planning Policy & Specialist Advice Team.

#### Completions - 11 year period (2002/03 - 2012/13) - by policy area (gross)

Policy areas as defined by South Gloucestershire Local Plan 2006.

#### Completions by type (2002/03 - 2012/13) (gross)

Mobile: Includes caravans.

Other: Anything not falling into the other three categories and is predominantly accommodation for Gypsy / Traveller and Travelling Showpeople.

# Completions by source (2002/03 - 2012/13) (gross)

Conversions are existing houses and flats to new houses and flats

Change of use are changes of use of any other buildings to houses and flats e.g. agricultural barns, offices, shops, former industrial buildings.

#### Completions by number of bedrooms (2002/03 - 2012/13) (gross)



Profiles produced by The Corporate Research Team, South Gloucestershire Council. September 2013 Data collated by Strategic Planning Policy & Specialist Advice Team.

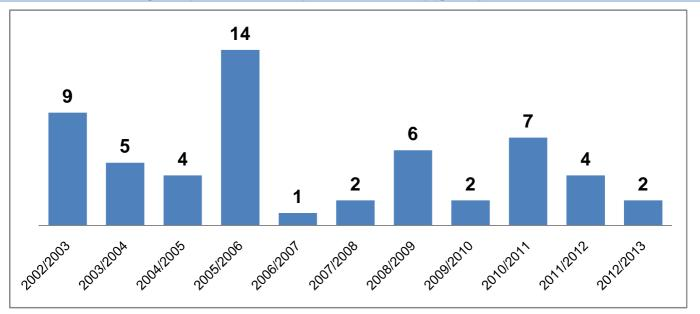
#### Parish of:

Sodbury

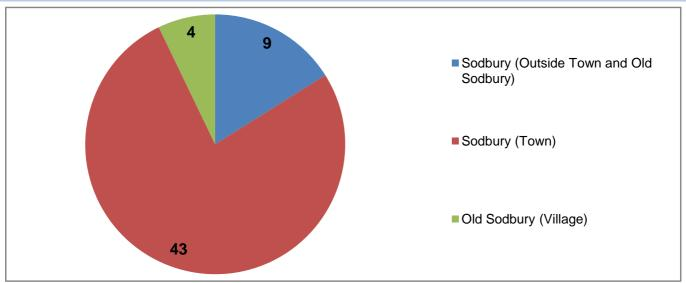
# Total dwelling completions - 11 year period (2002/03 - 2012/13)

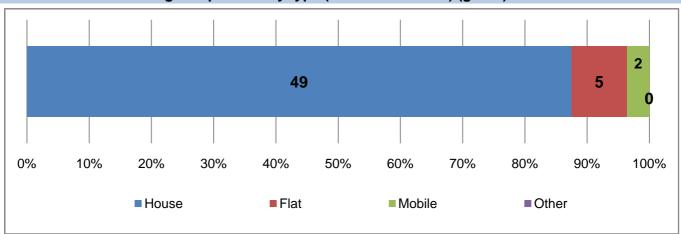
New homes built (gross):	56
Losses (through demolition or conversion):	8
Total new homes (net):	48

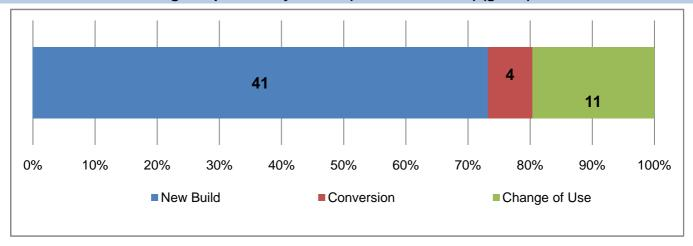
#### Annual dwelling completions - trend (2002/03 - 2012/13) (gross)



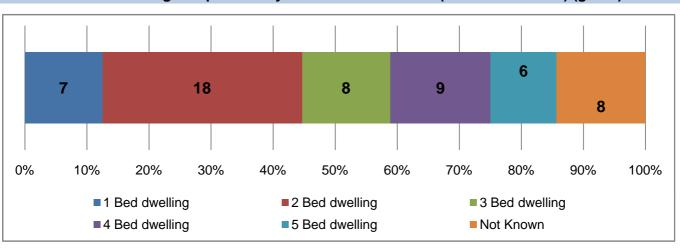
# Dwelling completions - 11 year period (2002/03 - 2012/13) - by policy area (gross)







#### Number of dwelling completions by number of bedrooms (2002/03 - 2012/13) (gross)



#### **Notes**

Profiles produced by The Corporate Research Team, South Gloucestershire Council. September 2013 Data collated by Strategic Planning Policy & Specialist Advice Team.

#### Completions - 11 year period (2002/03 - 2012/13) - by policy area (gross)

Policy areas as defined by South Gloucestershire Local Plan 2006.

# Completions by type (2002/03 - 2012/13) (gross)

Mobile: Includes caravans.

Other: Anything not falling into the other three categories and is predominantly accommodation for Gypsy / Traveller and Travelling Showpeople.

# Completions by source (2002/03 - 2012/13) (gross)

Conversions are existing houses and flats to new houses and flats

Change of use are changes of use of any other buildings to houses and flats e.g. agricultural barns, offices, shops, former industrial buildings.

# Completions by number of bedrooms (2002/03 - 2012/13) (gross)



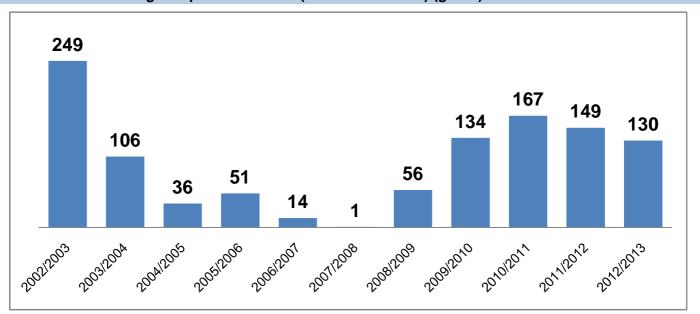
Profiles produced by The Corporate Research Team, South Gloucestershire Council. September 2013 Data collated by Strategic Planning Policy & Specialist Advice Team.

Parish of: Stoke Gifford

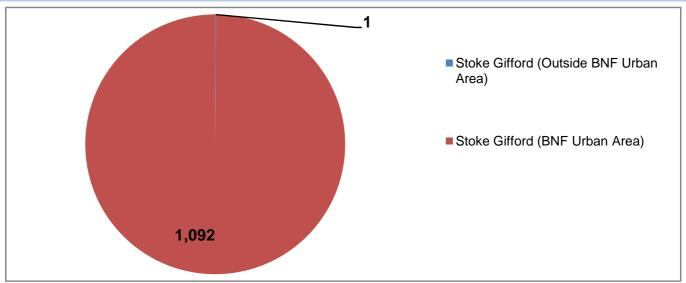
### Total dwelling completions - 11 year period (2002/03 - 2012/13)

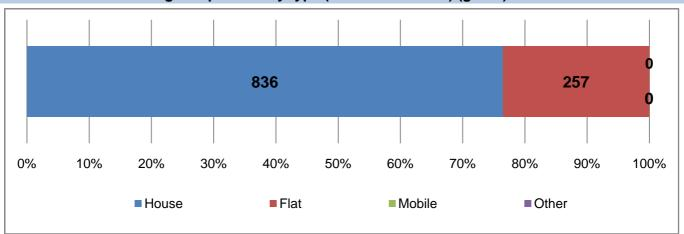
New homes built (gross):	1,093
Losses (through demolition or conversion):	15
Total new homes (net):	1,078

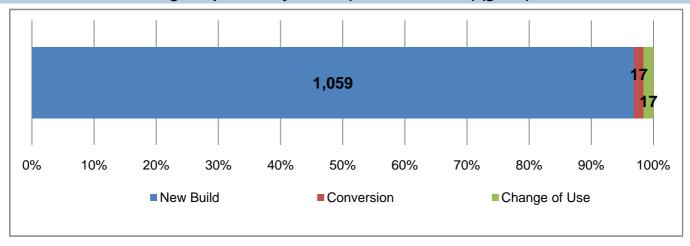
### Annual dwelling completions - trend (2002/03 - 2012/13) (gross)



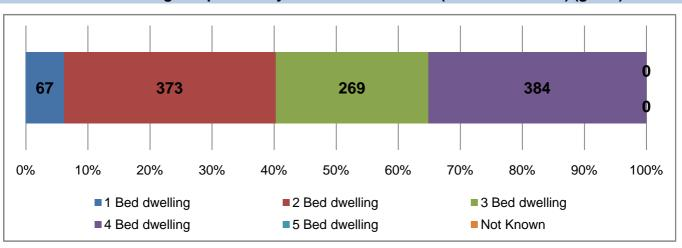
### Dwelling completions - 11 year period (2002/03 - 2012/13) - by policy area (gross)







### Number of dwelling completions by number of bedrooms (2002/03 - 2012/13) (gross)



#### **Notes**

Profiles produced by The Corporate Research Team, South Gloucestershire Council. September 2013 Data collated by Strategic Planning Policy & Specialist Advice Team.

### Completions - 11 year period (2002/03 - 2012/13) - by policy area (gross)

Policy areas as defined by South Gloucestershire Local Plan 2006.

### Completions by type (2002/03 - 2012/13) (gross)

Mobile: Includes caravans.

Other: Anything not falling into the other three categories and is predominantly accommodation for Gypsy / Traveller and Travelling Showpeople.

### Completions by source (2002/03 - 2012/13) (gross)

Conversions are existing houses and flats to new houses and flats

Change of use are changes of use of any other buildings to houses and flats e.g. agricultural barns, offices, shops, former industrial buildings.

### Completions by number of bedrooms (2002/03 - 2012/13) (gross)



Profiles produced by The Corporate Research Team, South Gloucestershire Council. September 2013 Data collated by Strategic Planning Policy & Specialist Advice Team.

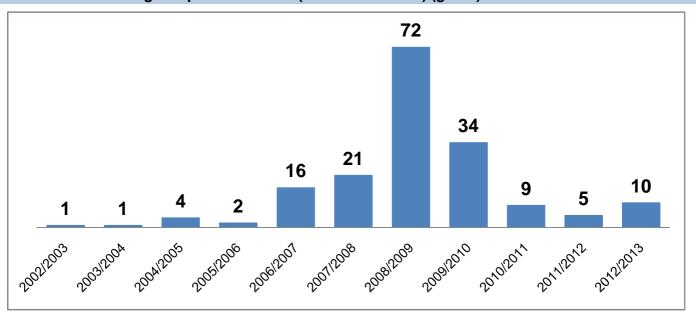
### Parish of:

**Thornbury** 

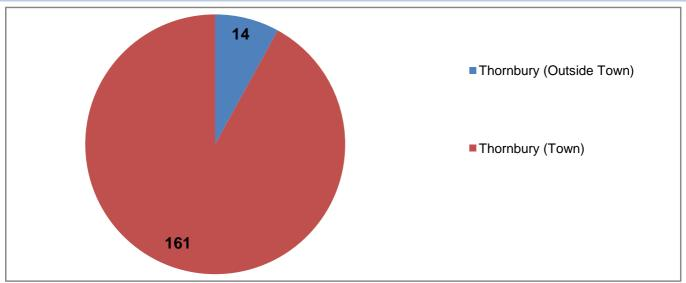
### Total dwelling completions - 11 year period (2002/03 - 2012/13)

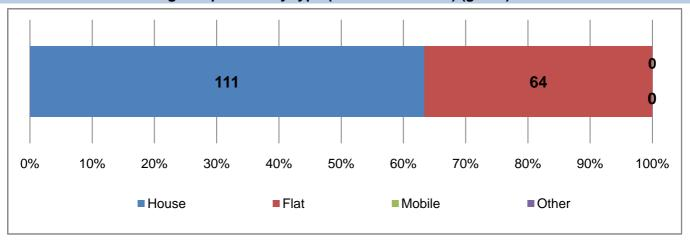
New homes built (gross):	175
Losses (through demolition or conversion):	11
Total new homes (net):	164

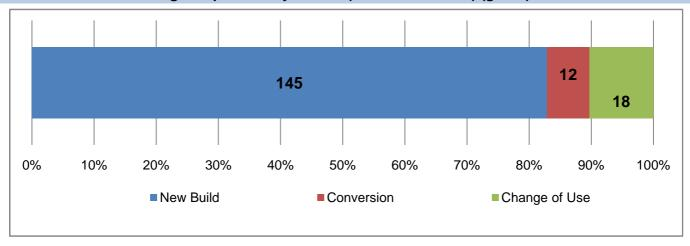
### Annual dwelling completions - trend (2002/03 - 2012/13) (gross)



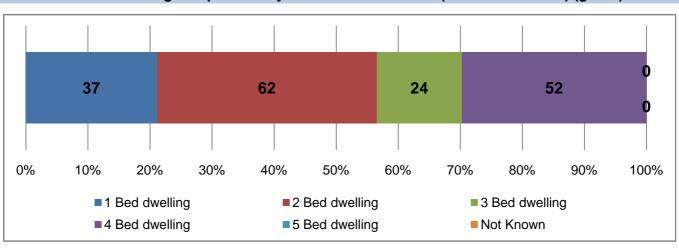
## Dwelling completions - 11 year period (2002/03 - 2012/13) - by policy area (gross)







### Number of dwelling completions by number of bedrooms (2002/03 - 2012/13) (gross)



#### **Notes**

Profiles produced by The Corporate Research Team, South Gloucestershire Council. September 2013 Data collated by Strategic Planning Policy & Specialist Advice Team.

### Completions - 11 year period (2002/03 - 2012/13) - by policy area (gross)

Policy areas as defined by South Gloucestershire Local Plan 2006.

#### Completions by type (2002/03 - 2012/13) (gross)

Mobile: Includes caravans.

Other: Anything not falling into the other three categories and is predominantly accommodation for Gypsy / Traveller and Travelling Showpeople.

#### Completions by source (2002/03 - 2012/13) (gross)

Conversions are existing houses and flats to new houses and flats

Change of use are changes of use of any other buildings to houses and flats e.g. agricultural barns, offices, shops, former industrial buildings.

### Completions by number of bedrooms (2002/03 - 2012/13) (gross)



Profiles produced by The Corporate Research Team, South Gloucestershire Council. September 2013 Data collated by Strategic Planning Policy & Specialist Advice Team.

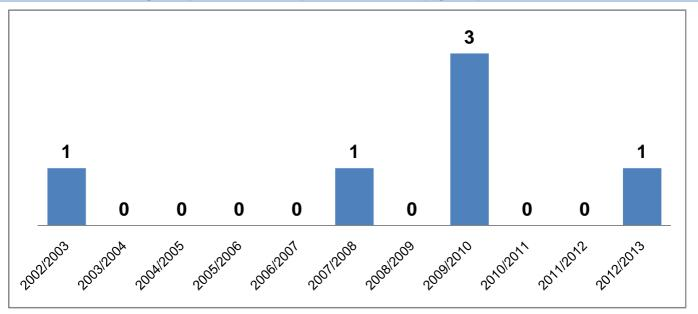
### Parish of:

**Tormarton** 

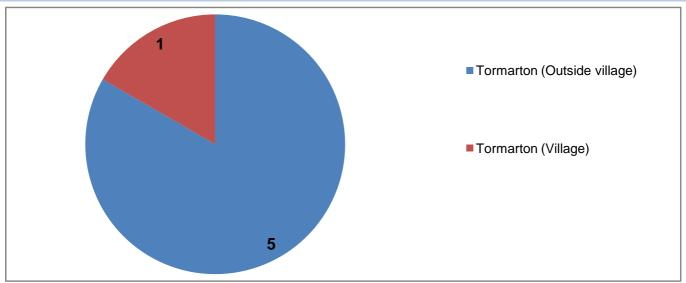
# Total dwelling completions - 11 year period (2002/03 - 2012/13)

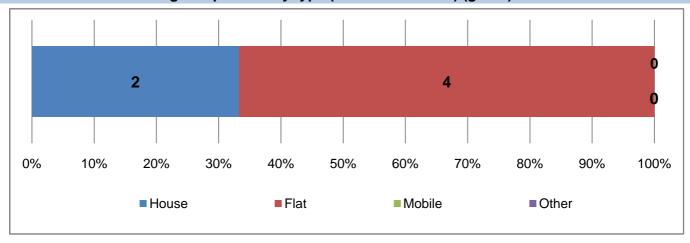
New homes built (gross):	6
Losses (through demolition or conversion):	1
Total new homes (net):	5

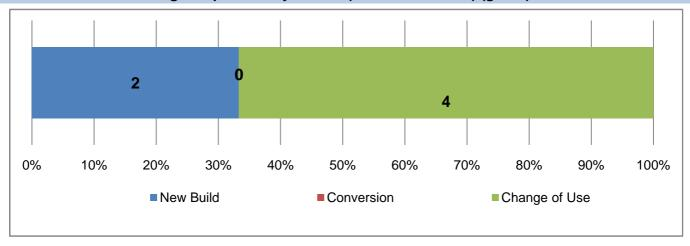
### Annual dwelling completions - trend (2002/03 - 2012/13) (gross)



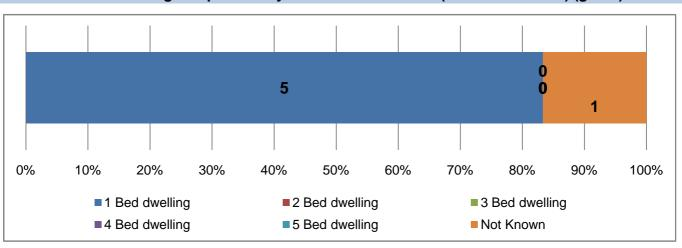
# Dwelling completions - 11 year period (2002/03 - 2012/13) - by policy area (gross)







### Number of dwelling completions by number of bedrooms (2002/03 - 2012/13) (gross)



#### **Notes**

Profiles produced by The Corporate Research Team, South Gloucestershire Council. September 2013 Data collated by Strategic Planning Policy & Specialist Advice Team.

### Completions - 11 year period (2002/03 - 2012/13) - by policy area (gross)

Policy areas as defined by South Gloucestershire Local Plan 2006.

### Completions by type (2002/03 - 2012/13) (gross)

Mobile: Includes caravans.

Other: Anything not falling into the other three categories and is predominantly accommodation for Gypsy / Traveller and Travelling Showpeople.

### Completions by source (2002/03 - 2012/13) (gross)

Conversions are existing houses and flats to new houses and flats

Change of use are changes of use of any other buildings to houses and flats e.g. agricultural barns, offices, shops, former industrial buildings.

### Completions by number of bedrooms (2002/03 - 2012/13) (gross)



Profiles produced by The Corporate Research Team, South Gloucestershire Council. September 2013 Data collated by Strategic Planning Policy & Specialist Advice Team.

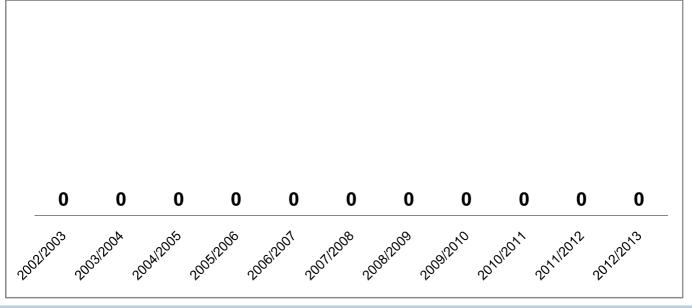
Parish of:

**Tortworth** 

Total dwelling completions - 11 year period (2002/03 - 2012/13)

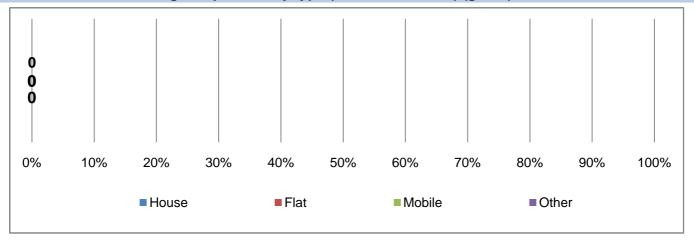
New homes built (gross):	0
Losses (through demolition or conversion):	0
Total new homes (net):	0

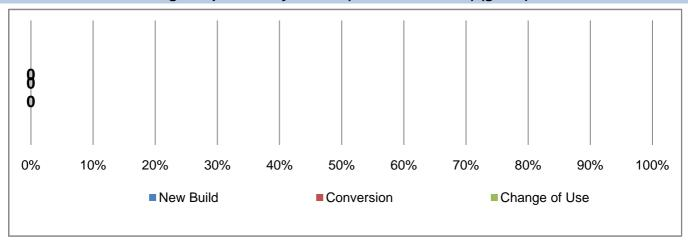
Annual dwelling completions - trend (2002/03 - 2012/13) (gross)



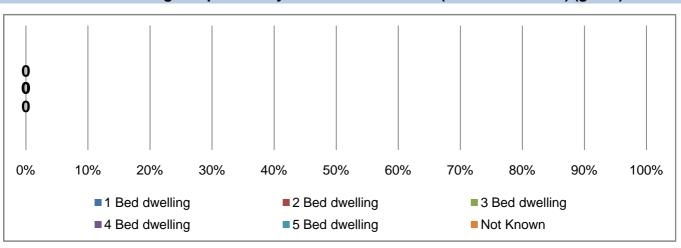
Dwelling completions - 11 year period (2002/03 - 2012/13) - by policy area (gross)

No sub-policy areas within this area





### Number of dwelling completions by number of bedrooms (2002/03 - 2012/13) (gross)



#### **Notes**

Profiles produced by The Corporate Research Team, South Gloucestershire Council. September 2013 Data collated by Strategic Planning Policy & Specialist Advice Team.

### Completions - 11 year period (2002/03 - 2012/13) - by policy area (gross)

Policy areas as defined by South Gloucestershire Local Plan 2006.

#### Completions by type (2002/03 - 2012/13) (gross)

Mobile: Includes caravans.

Other: Anything not falling into the other three categories and is predominantly accommodation for Gypsy / Traveller and Travelling Showpeople.

#### Completions by source (2002/03 - 2012/13) (gross)

Conversions are existing houses and flats to new houses and flats

Change of use are changes of use of any other buildings to houses and flats e.g. agricultural barns, offices, shops, former industrial buildings.

### Completions by number of bedrooms (2002/03 - 2012/13) (gross)



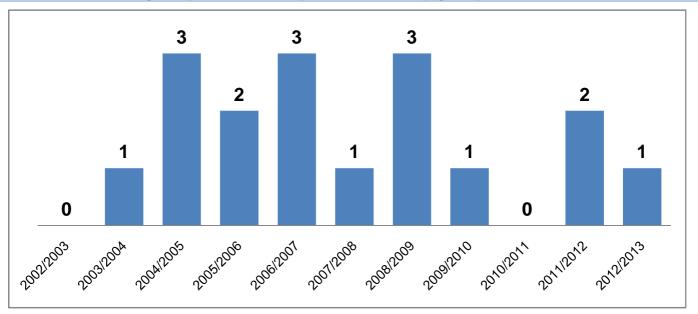
Profiles produced by The Corporate Research Team, South Gloucestershire Council. September 2013 Data collated by Strategic Planning Policy & Specialist Advice Team.

# Parish of: Tytherington

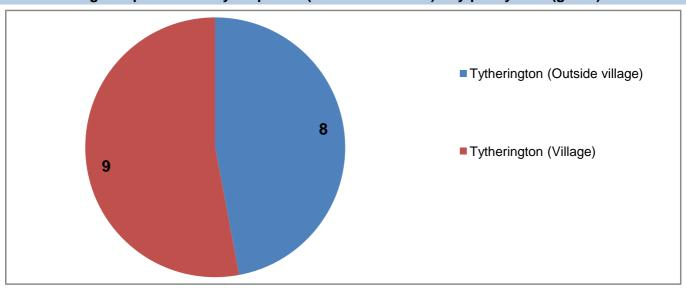
Total dwelling completions - 11 year period (2002/03 - 2012/13)

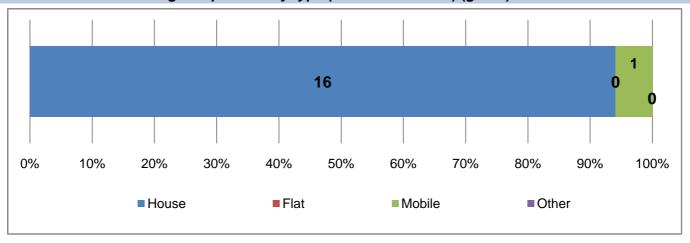
New homes built (gross):	17
Losses (through demolition or conversion):	0
Total new homes (net):	17

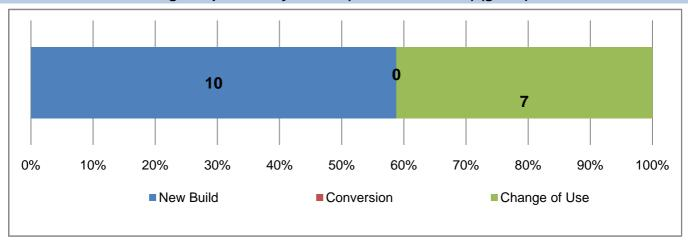
### Annual dwelling completions - trend (2002/03 - 2012/13) (gross)



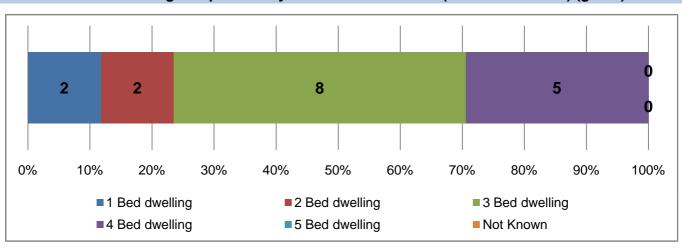
# Dwelling completions - 11 year period (2002/03 - 2012/13) - by policy area (gross)







### Number of dwelling completions by number of bedrooms (2002/03 - 2012/13) (gross)



#### **Notes**

Profiles produced by The Corporate Research Team, South Gloucestershire Council. September 2013 Data collated by Strategic Planning Policy & Specialist Advice Team.

### Completions - 11 year period (2002/03 - 2012/13) - by policy area (gross)

Policy areas as defined by South Gloucestershire Local Plan 2006.

#### Completions by type (2002/03 - 2012/13) (gross)

Mobile: Includes caravans.

Other: Anything not falling into the other three categories and is predominantly accommodation for Gypsy / Traveller and Travelling Showpeople.

#### Completions by source (2002/03 - 2012/13) (gross)

Conversions are existing houses and flats to new houses and flats

Change of use are changes of use of any other buildings to houses and flats e.g. agricultural barns, offices, shops, former industrial buildings.

### Completions by number of bedrooms (2002/03 - 2012/13) (gross)



Profiles produced by The Corporate Research Team, South Gloucestershire Council. September 2013 Data collated by Strategic Planning Policy & Specialist Advice Team.

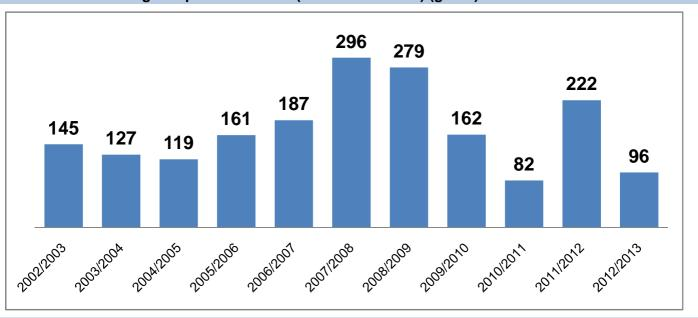
### Parish of:

# Unparished Area (Kingswood & Staple Hill area)

Total dwelling completions - 11 year period (2002/03 - 2012/13)

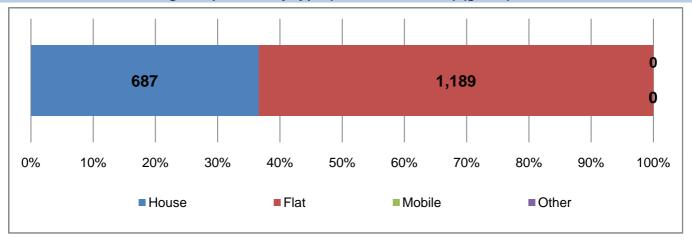
New homes built (gross):	1,876
Losses (through demolition or conversion):	191
Total new homes (net):	1,685

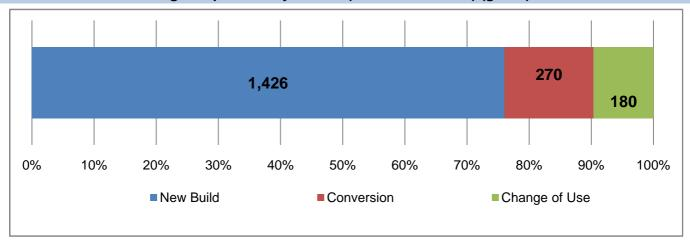
### Annual dwelling completions - trend (2002/03 - 2012/13) (gross)



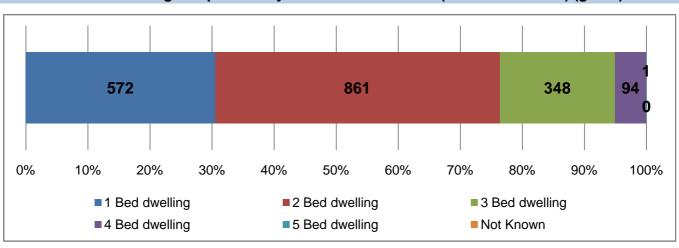
### Dwelling completions - 11 year period (2002/03 - 2012/13) - by policy area (gross)

No sub-policy areas within this area





### Number of dwelling completions by number of bedrooms (2002/03 - 2012/13) (gross)



#### **Notes**

Profiles produced by The Corporate Research Team, South Gloucestershire Council. September 2013 Data collated by Strategic Planning Policy & Specialist Advice Team.

### Completions - 11 year period (2002/03 - 2012/13) - by policy area (gross)

Policy areas as defined by South Gloucestershire Local Plan 2006.

### Completions by type (2002/03 - 2012/13) (gross)

Mobile: Includes caravans.

Other: Anything not falling into the other three categories and is predominantly accommodation for Gypsy / Traveller and Travelling Showpeople.

### Completions by source (2002/03 - 2012/13) (gross)

Conversions are existing houses and flats to new houses and flats

Change of use are changes of use of any other buildings to houses and flats e.g. agricultural barns, offices, shops, former industrial buildings.

### Completions by number of bedrooms (2002/03 - 2012/13) (gross)



Profiles produced by The Corporate Research Team, South Gloucestershire Council. September 2013 Data collated by Strategic Planning Policy & Specialist Advice Team.

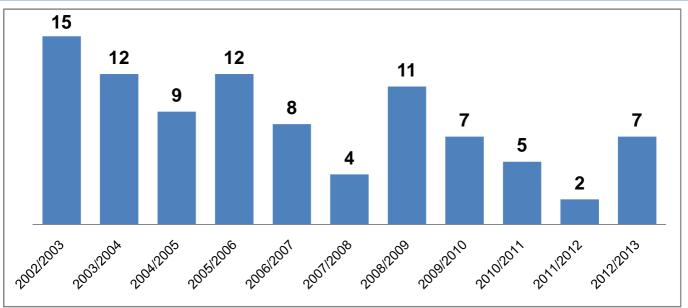
### Parish of: W

## Westerleigh

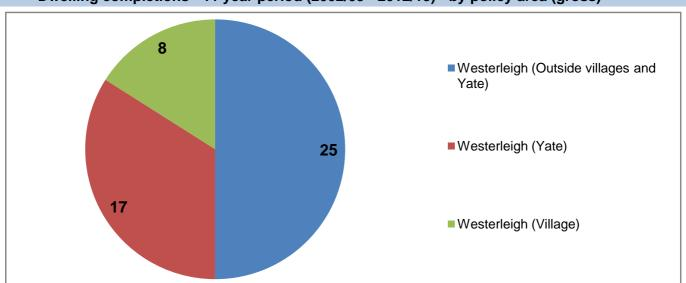
# Total dwelling completions - 11 year period (2002/03 - 2012/13)

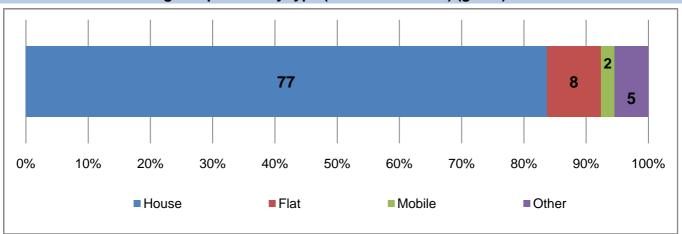
New homes built (gross):	92
Losses (through demolition or conversion):	21
Total new homes (net):	71

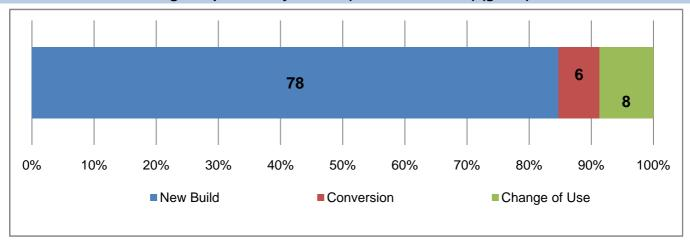
### Annual dwelling completions - trend (2002/03 - 2012/13) (gross)



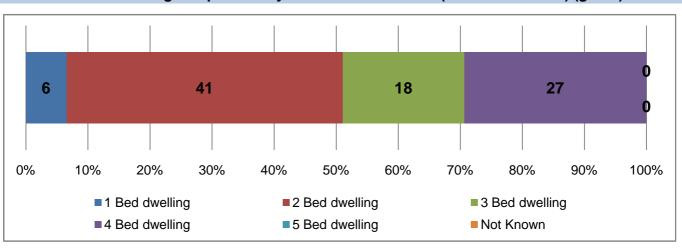
## Dwelling completions - 11 year period (2002/03 - 2012/13) - by policy area (gross)







### Number of dwelling completions by number of bedrooms (2002/03 - 2012/13) (gross)



#### **Notes**

Profiles produced by The Corporate Research Team, South Gloucestershire Council. September 2013 Data collated by Strategic Planning Policy & Specialist Advice Team.

### Completions - 11 year period (2002/03 - 2012/13) - by policy area (gross)

Policy areas as defined by South Gloucestershire Local Plan 2006.

#### Completions by type (2002/03 - 2012/13) (gross)

Mobile: Includes caravans.

Other: Anything not falling into the other three categories and is predominantly accommodation for Gypsy / Traveller and Travelling Showpeople.

### Completions by source (2002/03 - 2012/13) (gross)

Conversions are existing houses and flats to new houses and flats

Change of use are changes of use of any other buildings to houses and flats e.g. agricultural barns, offices, shops, former industrial buildings.

### Completions by number of bedrooms (2002/03 - 2012/13) (gross)



Profiles produced by The Corporate Research Team, South Gloucestershire Council. September 2013 Data collated by Strategic Planning Policy & Specialist Advice Team.

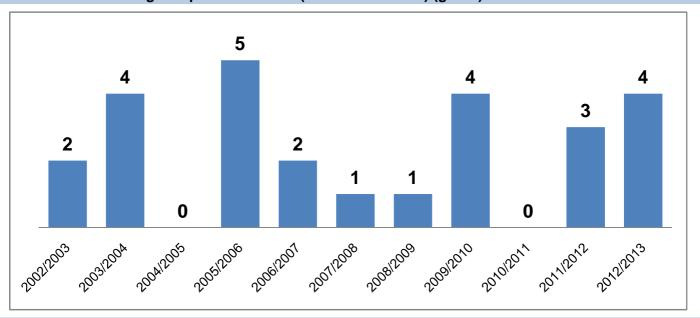
Parish of:

# Wick & Abson

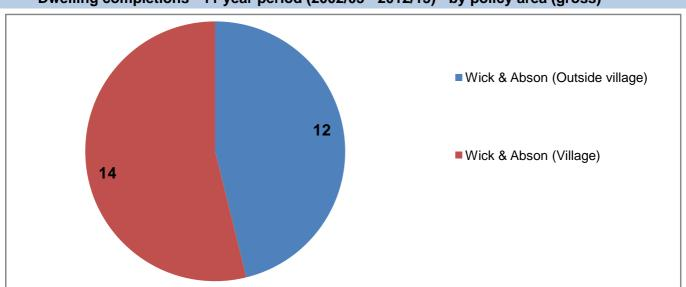
### Total dwelling completions - 11 year period (2002/03 - 2012/13)

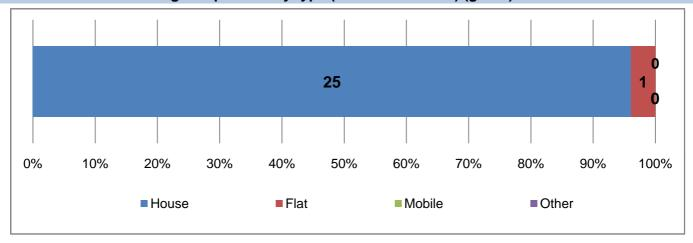
New homes built (gross):	26
Losses (through demolition or conversion):	6
Total new homes (net):	20

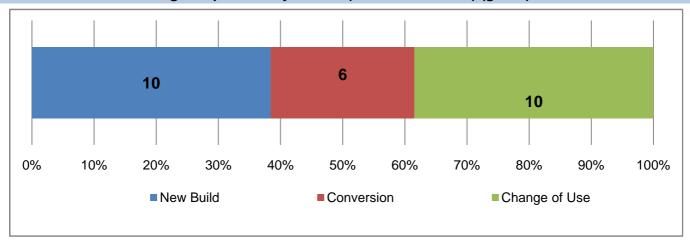
### Annual dwelling completions - trend (2002/03 - 2012/13) (gross)



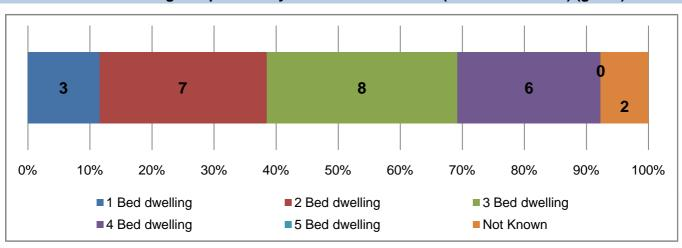
# Dwelling completions - 11 year period (2002/03 - 2012/13) - by policy area (gross)







### Number of dwelling completions by number of bedrooms (2002/03 - 2012/13) (gross)



#### **Notes**

Profiles produced by The Corporate Research Team, South Gloucestershire Council. September 2013 Data collated by Strategic Planning Policy & Specialist Advice Team.

### Completions - 11 year period (2002/03 - 2012/13) - by policy area (gross)

Policy areas as defined by South Gloucestershire Local Plan 2006.

#### Completions by type (2002/03 - 2012/13) (gross)

Mobile: Includes caravans.

Other: Anything not falling into the other three categories and is predominantly accommodation for Gypsy / Traveller and Travelling Showpeople.

### Completions by source (2002/03 - 2012/13) (gross)

Conversions are existing houses and flats to new houses and flats

Change of use are changes of use of any other buildings to houses and flats e.g. agricultural barns, offices, shops, former industrial buildings.

### Completions by number of bedrooms (2002/03 - 2012/13) (gross)



Profiles produced by The Corporate Research Team, South Gloucestershire Council. September 2013 Data collated by Strategic Planning Policy & Specialist Advice Team.

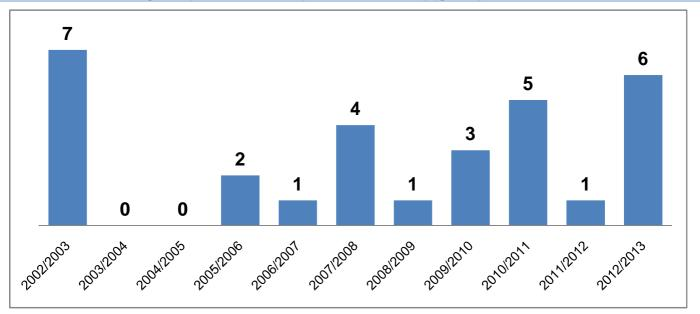
Parish of:

**Wickwar** 

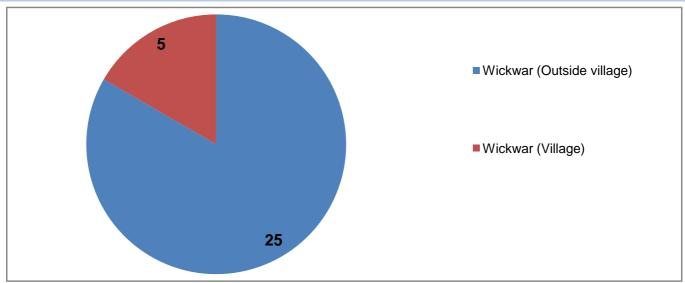
### Total dwelling completions - 11 year period (2002/03 - 2012/13)

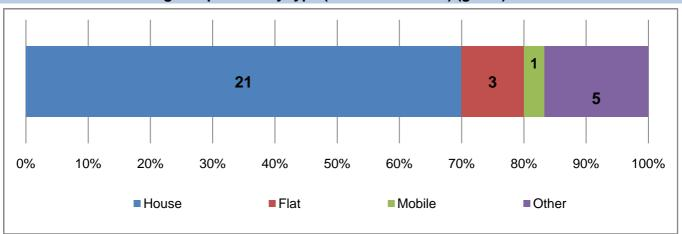
New homes built (gross):	30
Losses (through demolition or conversion):	0
Total new homes (net):	30

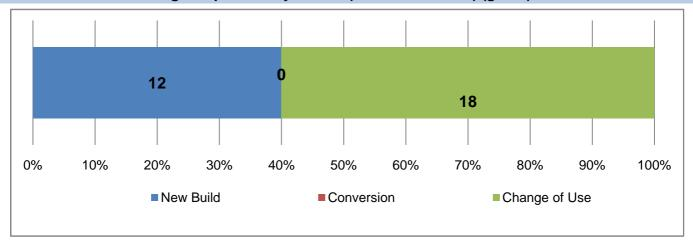
### Annual dwelling completions - trend (2002/03 - 2012/13) (gross)



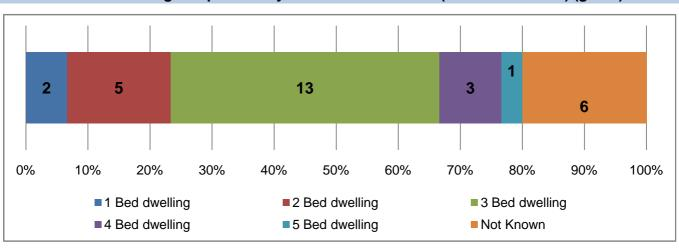
## Dwelling completions - 11 year period (2002/03 - 2012/13) - by policy area (gross)







### Number of dwelling completions by number of bedrooms (2002/03 - 2012/13) (gross)



#### **Notes**

Profiles produced by The Corporate Research Team, South Gloucestershire Council. September 2013 Data collated by Strategic Planning Policy & Specialist Advice Team.

### Completions - 11 year period (2002/03 - 2012/13) - by policy area (gross)

Policy areas as defined by South Gloucestershire Local Plan 2006.

#### Completions by type (2002/03 - 2012/13) (gross)

Mobile: Includes caravans.

Other: Anything not falling into the other three categories and is predominantly accommodation for Gypsy / Traveller and Travelling Showpeople.

### Completions by source (2002/03 - 2012/13) (gross)

Conversions are existing houses and flats to new houses and flats

Change of use are changes of use of any other buildings to houses and flats e.g. agricultural barns, offices, shops, former industrial buildings.

### Completions by number of bedrooms (2002/03 - 2012/13) (gross)



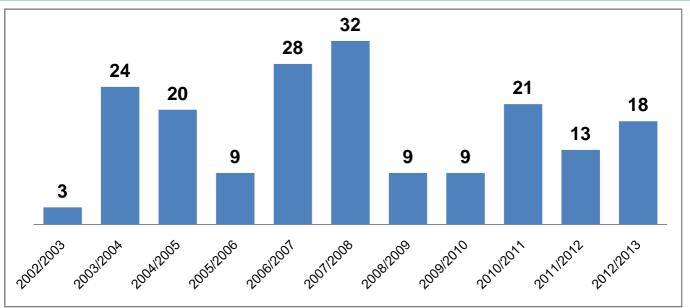
Profiles produced by The Corporate Research Team, South Gloucestershire Council. September 2013 Data collated by Strategic Planning Policy & Specialist Advice Team.

### Parish of: Winterbourne

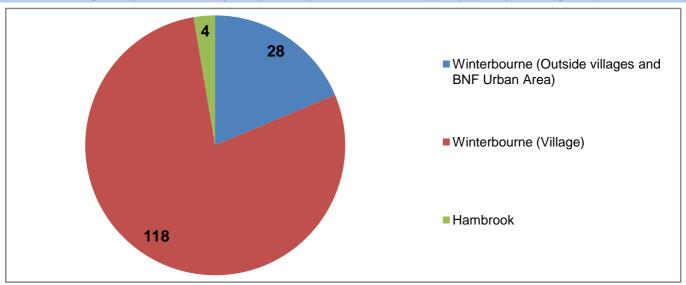
# Total dwelling completions - 11 year period (2002/03 - 2012/13)

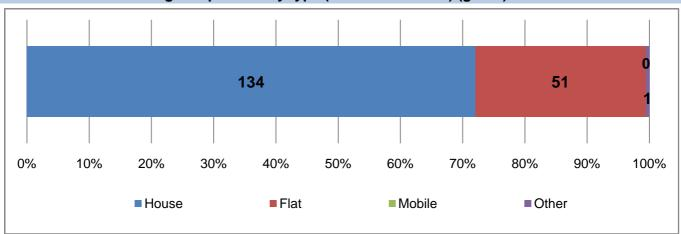
New homes built (gross):	186
Losses (through demolition or conversion):	30
Total new homes (net):	156

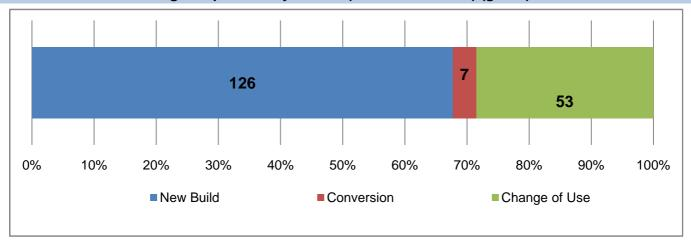
### Annual dwelling completions - trend (2002/03 - 2012/13) (gross)



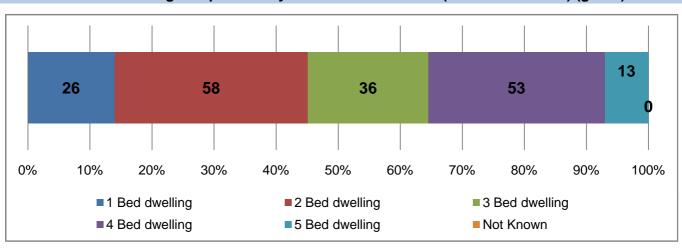
### Dwelling completions - 11 year period (2002/03 - 2012/13) - by policy area (gross)







### Number of dwelling completions by number of bedrooms (2002/03 - 2012/13) (gross)



#### **Notes**

Profiles produced by The Corporate Research Team, South Gloucestershire Council. September 2013 Data collated by Strategic Planning Policy & Specialist Advice Team.

### Completions - 11 year period (2002/03 - 2012/13) - by policy area (gross)

Policy areas as defined by South Gloucestershire Local Plan 2006.

#### Completions by type (2002/03 - 2012/13) (gross)

Mobile: Includes caravans.

Other: Anything not falling into the other three categories and is predominantly accommodation for Gypsy / Traveller and Travelling Showpeople.

### Completions by source (2002/03 - 2012/13) (gross)

Conversions are existing houses and flats to new houses and flats

Change of use are changes of use of any other buildings to houses and flats e.g. agricultural barns, offices, shops, former industrial buildings.

### Completions by number of bedrooms (2002/03 - 2012/13) (gross)



Profiles produced by The Corporate Research Team, South Gloucestershire Council. September 2013 Data collated by Strategic Planning Policy & Specialist Advice Team.

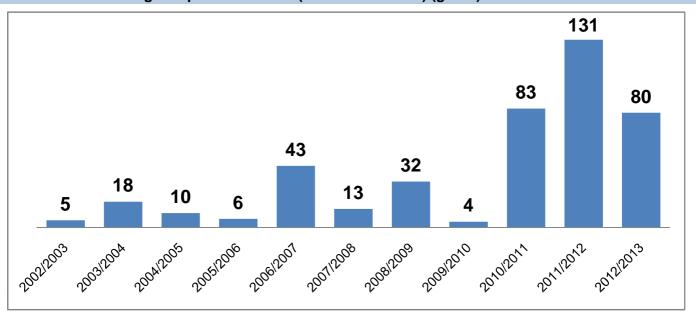
### Parish of:

Yate

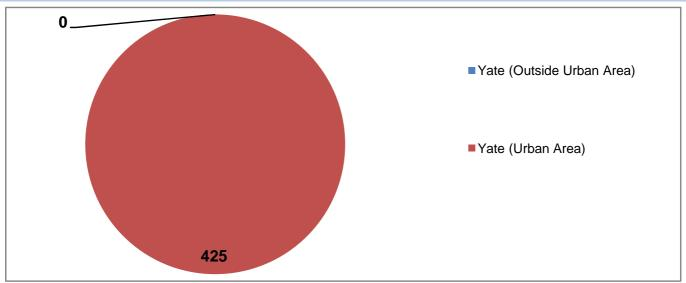
# Total dwelling completions - 11 year period (2002/03 - 2012/13)

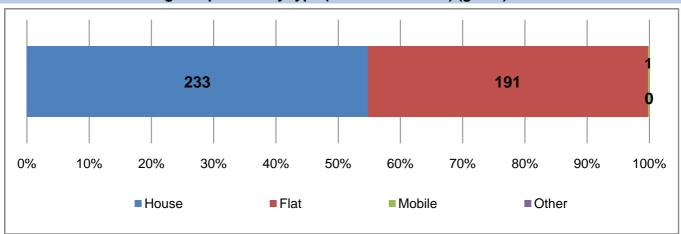
New homes built (gross):	425
Losses (through demolition or conversion):	45
Total new homes (net):	380

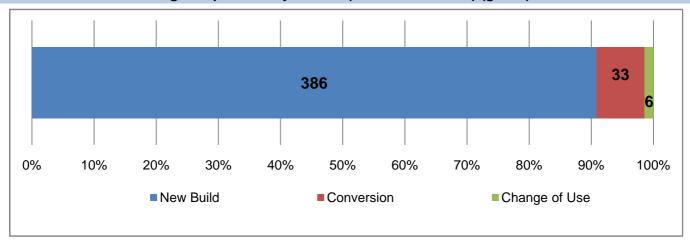
### Annual dwelling completions - trend (2002/03 - 2012/13) (gross)



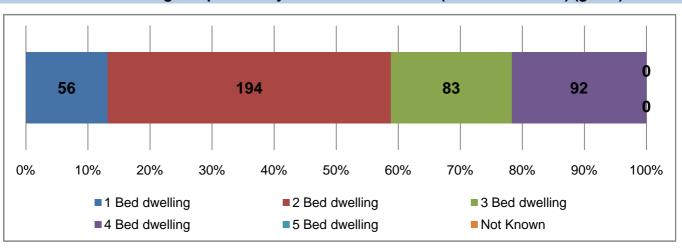
# Dwelling completions - 11 year period (2002/03 - 2012/13) - by policy area (gross)







### Number of dwelling completions by number of bedrooms (2002/03 - 2012/13) (gross)



#### **Notes**

Profiles produced by The Corporate Research Team, South Gloucestershire Council. September 2013 Data collated by Strategic Planning Policy & Specialist Advice Team.

### Completions - 11 year period (2002/03 - 2012/13) - by policy area (gross)

Policy areas as defined by South Gloucestershire Local Plan 2006.

#### Completions by type (2002/03 - 2012/13) (gross)

Mobile: Includes caravans.

Other: Anything not falling into the other three categories and is predominantly accommodation for Gypsy / Traveller and Travelling Showpeople.

### Completions by source (2002/03 - 2012/13) (gross)

Conversions are existing houses and flats to new houses and flats

Change of use are changes of use of any other buildings to houses and flats e.g. agricultural barns, offices, shops, former industrial buildings.

### Completions by number of bedrooms (2002/03 - 2012/13) (gross)