Welcome to your guide to transport options in the **Bradley Stoke area.**

This guide provides an overview of all transport options in Bradley Stoke and the surrounding areas.

The map overleaf shows all bus services, the train stations and cycle paths. The bus services are colour coded to help you. A summary of services is shown in the Bus Frequency Guide below which includes approximate daytime and evening frequencies for all days of the week.

Daytime means up to 6pm and Evenings from 6pm. The numbers shown indicate how often the buses run. For example the number 30 would show that a bus runs every 30 minutes, 120 indicates a bus every 2 hours.

For all bus services, generally a Sunday service applies on Bus services which also stop at a station are indicated with the

symbol ≥ and hospitals are indicated by ■.

Bus services which are mainly wheelchair accessible are indicated with 6 and those which have low floor buses for most journeys are indicated with 6, however please check with the operator before travelling.

For bus timetable information contact Traveline on 0871 200 22 33 (calls from landlines cost 10p per minute plus network extras) or visit www.traveline.info For rail timetable information contact National Rail on 08457 48 49 50 or visit www.nationalrail.co.uk.

Bus Frequency Guide



Chepstow Daytime Evenings Aust Interchange Mon-Fri I jny Aztec West, I jny Roundabout _ _ Cribbs Causeway (pm only)

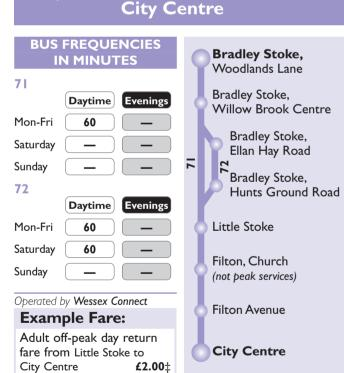
Operated by First

Peak hours only; morning into Bristol, afternoon from Bristol



Filton, Church

Bristol Bus Station



† Bus and rail fare information

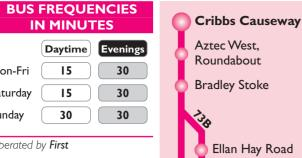
This information is correct at time of printing and subject to change. For the most up-to-date fare information please contact the operator. Adult Day Return (off-peak) is valid from 9am, peak fares apply before 9am.

Don't forget, if you plan to use the bus regularly there are several options such as day tickets which enable you to use an operator's service all day for just one price. Weekly, monthly and annual passes are usually available which can provide substantial savings. Contact the operator for details.

Season tickets and other discounts are also available for rail travellers, contact National Rail enquiries for details.

Bus Operators	
First	0845 602 0156 www.firstgroup.com
Severnside Transport	(01454) 868383
Wessex Connect	0845 838 7080 www.wessexconnect.net





Operated by First Evening buses operate to The Venue at Cribbs Causeway

Example Fare:

Saturday

Sunday

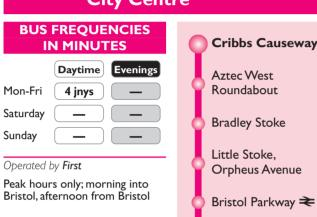
Adult off-peak day return fare from Bradley Stoke to Cribbs Causeway £2.80‡



City Centre

City Centre

X73 Cribbs Causeway – City Centre



75 Cribbs Causeway – Hengrove 😉

BUS FREQUENCIES IN MINUTES	Cribbs Causeway
Daytime Evenings	Patchway, The Parade
Mon-Fri 10 30 Saturday 10 30	Filton, Royal Mail
Sunday 30 30	Filton Church
Operated by First	City Centre
	Bedminster
	Bishopsworth
Example Fare:	
Adult off-peak day return	Hartcliffe
fare from Patchway to City Centre £3.90‡	Hengrove

309, 310 Thornbury – Bristol Dursley – Thornbury

BUS FREQUENCIES

IN MINUTES		, ``
Daytime Evenings		Wotton-ı
Mon-Fri 30 # 120 *		(311)
Saturday 30 # 120 *	4	Charfield
Sunday 120 * 120 *	d	Thornbu
Operated by First		

Every 30 minutes between

Bristol and Thornbury. Every 120 minutes between Thornbury and Dursley * Between Bristol and Thornbury only

Through passengers to Dursley travel by service 310 to Thornbury with a guaranteed connection with service 311 for places between Thornbury and Bristol Bus Station



3 2 Thornbury – Fishponds **BUS FREQUENCIES** Thornbury IN MINUTES Daytime Evenings Alveston Mon-Fri 60 _ Stoke Lodge Saturday _ 4 jnys Bristol Parkway ₹ Sunday _ UWE, Operated by Severnside Transport Frenchay Campus Additional journeys run in Frenchay Hospital **H** peak periods between UWE and Thornbury

3 8 Cribbs Causeway – Keynsham 3 9 Cribbs Causeway – Bath

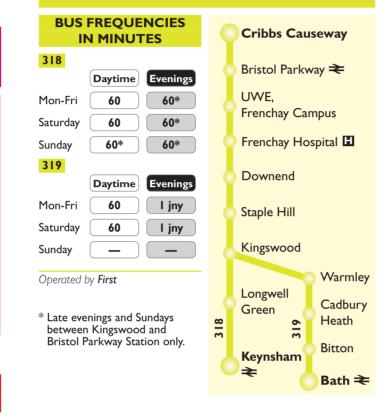
On Mondays to Fridays

some journeys serve

MOD Abbey Wood

Downend

Fishponds



482, 483 Chipping Sodbury – **Cribbs Causeway**

Chipping Sodbury

Cribbs Causeway

	Daytime	Evenings
Mon-Fri	60-120	2 jnys†
Saturday	60-120	I jny†
Sunday	4 jnys	_
Certain jo to Friday	by Wessex Courneys on a run via Azterom Cribbs	a Monday ec West

2 invest	
2 jnys† 1 jny† Yate, Shire Way	
Yate, Shopping Centr	е
Connect a Monday Yate Station ₹	
ec West Causeway Frampton Cotterell	
Winterbourne	
Bradley Stoke	
Aztec West (483 only)	

For all bus services, generally a Sunday service applies on Public Holidays. Bespoke school and works services are omitted for clarity.



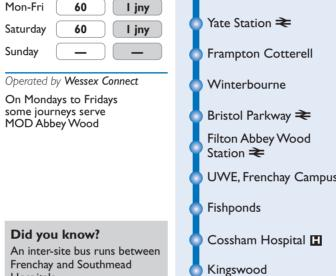
Daytime **Evenings** Downend 30 60# Frenchay Hospital H 60# 30 UWE, 60# Frenchay Campus Abbey Wood, MOD Operated by Wessex Connect (Peak times only) Bristol Parkway ₹ # Service 518 operates between Downend and Shirehampton only Southmead Hospital Shirehampton Avonmouth (517 only) 58 Chipping Sodbury – Hanham 💩 **BUS FREQUENCIES** Chipping Sodbury IN MINUTES Daytime Yate, Shopping Centre 60 I jny Yate Station → 60 I jny

Emersons Green – Avonmouth

5 8 Emersons Green – Shirehampton

Emersons Green

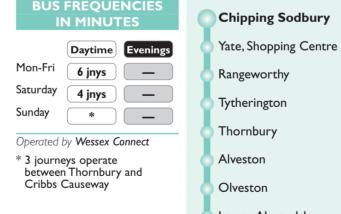
(Certain journeys only)



622 Chipping Sodbury – **Cribbs Causeway**

For more information call

(0117) 959 5417





Severn Beach ₹

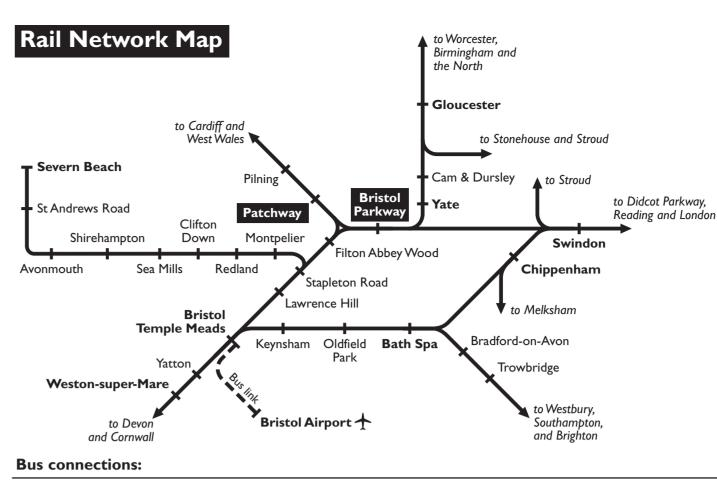
Hanham

625 UWE – Severn Beach

BUS FREQUENCIES IN MINUTES			UWE,
	N MINU	TES .	Frenchay Camp
	Daytime	Evenings	Bristol Parkwa
1on-Fri	60	_	
Saturday	60	_	Little Stoke
Sunday	*	_	Patchway
Operated	by Wessex (Connect	Cribbs Causew
	eys operate Causeway a Beach		Easter Compto
•	u know? going by bu	is to the	Pilning

train station you can save on

parking fees



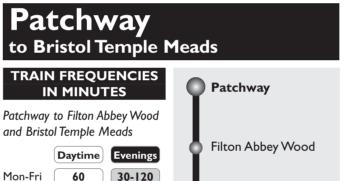
517

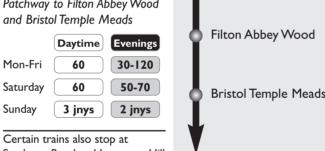
The following services stop a short walk from Patchway station. Bradley Stoke to Bristol City Centre Shirehampton to Emersons Green Bradley Stoke to Bristol City Centre Severn Beach to UWE

The following services stop at Bristol Parkway Station - 73 73B 312 318 319 517 518 581 625

₹ Rail Frequency Guide

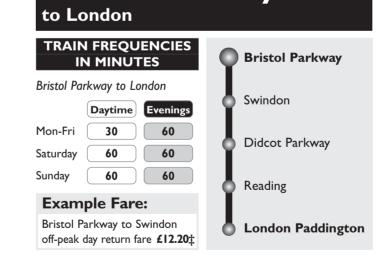
Weekend train times are subject to change due to the impact of engineering work across the network. Please check your train times before travelling.



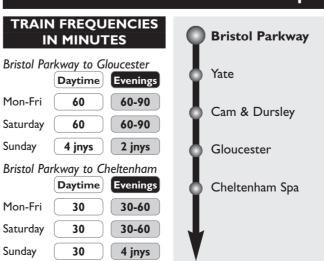


Stapleton Road and Lawrence Hill **Bristol Parkway**

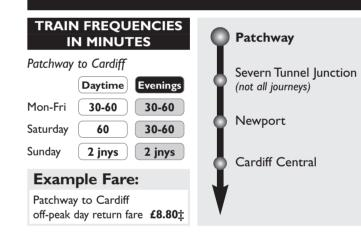
Avonmouth to Emersons Green



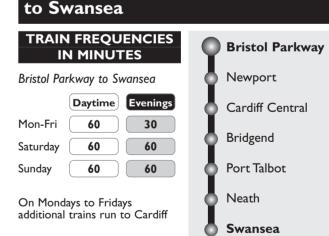
Bristol Parkway to Gloucester and Cheltenham Spa

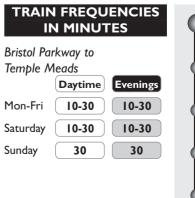


Patchway to Cardiff

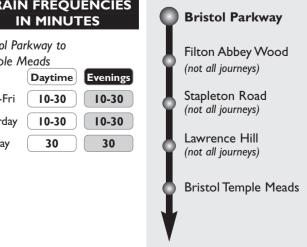


Bristol Parkway





Bristol Parkway to Bristol Temple Meads



Getting around Bradley Stoke and surrounding areas

In addition to public transport, the following options are available:

Yate, Sodbury & District Community Transport

Community transport provides transport for those who find it difficult to use conventional bus services. The council supports these services and / for those who have a Diamond Travelcard the dial-a-ride service is free of charge.

For further information call 0845 241 0985

Four Towns and Vale Link Community Transport

Thornbury and communities to the west of the M5 are mainly served by Four Towns and Vale link community transport.

For more information call (01454) 868 529

The Diamond Travelcard

If you are 60 or over, or eligible disabled, you can apply for a bus pass providing free off-peak travel on local buses anywhere in England.

For further information contact the concessionary hotline on (01454) 868004.

Youth Concessionary Fares

Young people aged 14-18 living in South Gloucestershire can apply for the Youth Unltd bus pass which entitles them to half adult fare on journeys starting or finishing within South Gloucestershire – terms and conditions apply. For more information see www.southglos.gov.uk/youthunltd

Car Sharing

Why not register on 2CarShare.com to see if anyone is going your way? You can register and search for matches free of charge from over 6000 contacts.

Taxi

There are two types of taxi: hackney carriages and private hire

The council sets fares charged by hackney carriages, whilst private hire vehicles operate on the basis that the fare is agreed between the driver and the customer

For more information visit:

www.southglos.gov.uk/BusinessMatters/Licensing/LicensingTaxis/

Bike

Cycling is a quick and cheap way to get around and also helps to keep you fit. South Gloucestershire Council produces many cycle maps free of charge. These are available online at www.southglos.gov.uk/cycling or alternatively phone (01454) 863640

2+

Powered two-wheeler

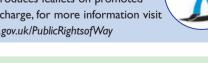
Travelling by motorbike or moped can help you avoid traffic jams and parking problems. South Gloucestershire Council is taking steps to make motorcycling easier and safer, through awareness campaigns and training. For more information visit

www.southglos.gov.uk/motorcycling

Walking

The cheapest way to get around and can contribute towards an active lifestyle.

The council produces leaflets on promoted walks free of charge, for more information visit www.southglos.gov.uk/PublicRightsofWay



PlusBUS

PlusBUS is one combined rail and bus ticket that gives you unlimited travel on most buses at either or both ends of many rail trips. It can be bought as an add-on to rail journeys that start or finish at participating rail stations.

There are currently two PlusBUS stations convenient to the South Gloucestershire area:- Bristol Parkway and Bristol Temple Meads. Customers should ask for a PlusBUS ticket when booking their rail tickets.

For further information: www.plusbus.info

Getting around

Bradley Stoke area

by Bus, Train, Bike and on Foot

February 2011

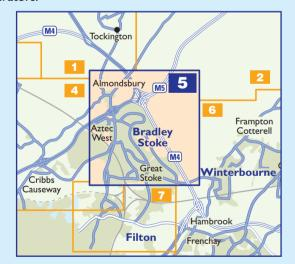








Welcome to the 6th edition of the **Bradley Stoke Area Transport Guide** which has been produced to help residents and visitors find their way around the area by sustainable transport. It has been produced by South Gloucestershire Council with assistance from transport



For help on planning a journey and timetable information contact Traveline on **0871 200 22 33** (calls from landlines cost 10p per minute plus network extras) or visit www.traveline.info

This information can be made available in other formats. Please phone (01454) 868004 if you need any of these or any other help to access Council services.

Contact us:

Integrated Transport Unit
South Gloucestershire Council
PO Box 2081
South Gloucestershire BS35 9BP

(01454) 868004 onthemove@southglos.gov.uk

While every care has been taken to ensure that the information shown in this guide is correct at time of publication (February 2011), South Gloucestershire Council will not be liable for any los damage or inconvenience resulting from any inaccuracies or subsequent changes. Bus operators change services at short notice so it is advisable to obtain the latest timetable information from





For continuation of services see Charfield Area Transport Guide X11 To Chepstow 22 To Chipping Sodbury 309 312 To Thornbury 310 To Thornbury (with connections to Dursley) **LOCAL TRANSPORT MAP OF BRADLEY STOKE** Lower **Almondsbury KEY Bus Services** Route operates in direction of * 1 Bus terminates **Walking Routes Cycle Routes** _____ Cycle lane **Promoted routes** Traffic free Rasy access trails **Symbols** Bradley Stoke Places of interest Railway and station **Scale** 483 To Cribbs Produced by FWT 3.2.11 www.fwt.co.uk **Aztec West** 75 To Cribbs Causeway 625 To Severn Beach Patchway 310 STOKE To Cribbs Causeway Charlton Hayes Little Stoke Development 72 73B 482 **Patchway** To Cribbs Causeway 581 To Winterbourne, Yate and Chipping Sodbury 312 318 319 5 Filton 72 To Hunts 581 62 services see Filton Area Ground Road **Airfield** Transport Guide To Bristol Parkway

Index to places served from Bradley Stoke

		Index to places serv
A	Abbey Wood	312 517 518 581
	Almondsbury	309 310 312
	Alveston	309 310 312 622
	Aust	XII
	Avonmouth	517
	Aztec West	XII 73 73B 309 310 312 483
В	Bath	319
	Bedminster	75
	Bishopsworth	75
	Bitton	319
	Bradley Stoke	71 72 73 73B X73 482 483
	Bradley Stoke Leisur	re Centre 72
	Bradley Stoke, Willo	w Brook Centre 71 72 73B
	Bristol Parkway ₹	73 73B X73 312
		318 319 517 518 581 625
	Bristol, City Centre	XII 71 72 73 73B
		X73 75 309 310
	Bromley Heath	517 518
C	Cadbury Heath	319
	Caldicot	XII
	Charfield	310 (311)
	Chepstow	XII
	Chipping Sodbury	482 483 581 622*
	Coombe Dingle	517 518
	Cribbs Causeway	XII 73 73B X73 75 309
		318 319 482 483 622 625
D	Downend	312 318 319 517 518
	Dursley	310 (311)
E	Easter Compton	625
	Emersons Green	517 518
F	Falfield	310 (311)
	Filton	XII 71 72 73 73B
		75 309 310 517 518
	Filton Abbey Wood	₹ 581
	Filton College	XII 71 72 75 309 310 517 518
	Fishponds	312 581
	Frampton Cotterell	482 483 581
	Frenchay Hospital	312 318 319 517 518
Н	Hanham	581
	Hartcliffe	75
	Hengrove	75
K	Keynsham ≥	318
	Kingswood	318 319 581
L	Little Stoke	71 72 73 73B X73 312
		318 319 482 483 517 518 625
	Lodge Causeway	581
	Longwell Green	318

Mangotsfield	517 518
Olveston	622
Patchway	73 73B X73 75 625
Pilning ≥	625
S Severn Beach ₹	625
Shirehampton	517 518
Soundwell	318 319
Southmead Hospital	517 518
Staple Hill	318 319
Stoke Gifford	72 73 73B X73 312
	318 319 517 518 581 625
Thornbury	309 310 312 622
Tockington	622
U UWE Frenchay Campus	312 318 319 517 518
	581 625
W Warmley	319
Westbury	517 518
Willsbridge	318
Winterbourne	482 483 581
Wotton-under-Edge	310 (311)
Y Yate Station ≥	482 483 581 622*

* indirect via Thornbury

310 (311) Through passengers to Dursley travel by service 310 to Thornbury with a guaranteed connection with service 311 for places between Thornbury and Dursley.

Making a complaint about bus services

If you have a complaint about a bus service then contact the operator direct, or if the complaint is about a council subsidised service you should also contact the council.



The Bus Appeals Body, the industry's non-statutory body, can also deal with complaints about operational issues, such as poor reliability, the bus not turning up at all, drivers or other staff being rude, etc.

It cannot deal with commercial issues, like fares and service levels, ticketing and timetabling, or routings, nor can it help if the issue has involved the Police or other legal authority.

You must always have written to the company first to give them a chance to sort out the issue.

To contact the Bus Appeals Body visit: www.busappealsbody.co.uk or call: (01782) 442855.



Produced by FWT 19.1.11 www.fwt.co.uk